Camp Croft Army Training Facility

Spartanburg County, South Carolina

GIS-Based Historical Photographic Analysis




Photo Sources: www.campcroft.com, www.schistory.net/campcroft



Prepared for the US Army Corps of Engineers, Huntsville Engineering and Support Center, Huntsville, Alabama.

by US Army Topographic Engineering Center Operations Division, Hydrologic & Environmental Analysis Branch 7701 Telegraph Road Alexandria, Virginia 22315-3864









TABLE OF CONTENTS



Photo Sources: www.schistory.net/campcroft

Cover	1
Table of Contents	2
Notice and Introduction	3
Historical Background Information	4
Project Location Graphics	5-6
Selected 1942 Map Features Atop Aerial Photos	7-15
1944 Road and Trail Network Atop Aerial Photos	16-18
Findings: Historical Photo Analysis	19
Note	20
Reference Guide	21
Area 1	22-28
Area 2	29-35
Area 3	36-42
Area 4	43-49
Glossary	50
Source Information	51-52
References	53



FORMER CAMP CROFT ARMY TRAINING FACILITY

SPARTANBURG COUNTY, SPARTANBURG, SC

HISTORICAL AERIAL PHOTOGRAPHIC ANALYSIS

OCTOBER 2005 REPORT

Prepared for the US Army Corps of Engineers, Huntsville Engineering and Support Center, Huntsville, Alabama.

By: US Army Topographic Engineering Center Operations Division, Hydrologic & Environmental Analysis Branch 7701 Telegraph Road Alexandria, Virginia 22315-3864

NOTICE

The views, opinions, and conclusions in this report are those of the author and should not be construed as official Department Of Army positions or policy unless so designated by other documentation. **INTRODUCTION**: The US Army Engineer Research and Development Center, Topographic Engineering Center (TEC), Hydrologic and Environmental Analysis Branch of the Operations Division was tasked to search, collect, and analyze historical aerial photographic records relative to the Formerly Used Defense Site (FUDS) area to identify potential areas of concern related to Munitions and Explosives of Concern (MEC). Areas of potential concern (such as ground scars, disturbed ground, impact craters, trenches, ranges) were identified and mapped based on the analysis of historical aerial photographs.

METHODOLOGY/ANALYSIS: This document presents the results of a historical aerial photographic analysis for the former Camp Croft Army Training Facility. The analysis presented in this document is primarily based upon interpretation of black and white, vertical aerial photography spanning selected years from 1942 to 1951. Stereo viewing was employed where overlapping photographs permitted its use. Selected features, derived through photo analysis, are displayed on selected photos of this study. A 1999 digital orthophoto (or photomap) by the South Carolina Department of Natural Resources was obtained and used as the current image map of the area. This orthophoto has a horizontal accuracy of about forty feet (per National Map Accuracy Standards). Three orthophotos (1942, 1944, 1951) were created by TEC in support of the analysis and to provide a historical view of the site. The 1999 orthophoto was used for the horizontal control for the historical photos. Also, selected rectified images were created to support mapping and analysis for various years. ERDAS 8.7 software was used to rectify these selected historical photos to the 1999 photomap of the site. ESRI's ArcView 3.2a software was used to digitize and create vector layers for the historical years. The data can be shown in a Geographic Information System (GIS) such as ArcView. Digital analysis is presented using ArcView 3.2a shape files and that data along with digital orthophotos, rectified photos, maps and the report are on a DVD. Microsoft PowerPoint 2003 was used to create this report.

The mapping coordinates for this project are referenced to UTM (Zone 17), NAD83 datum, GRS 1980 Spheroid, units in meters.



HISTORICAL BACKGROUND: Camp Croft consisted of land totaling 19,044.46 acres in Spartanburg County, South Carolina. On November 8, 1940, the War Department announced a new training center would be located in Spartanburg County, South Carolina. The climate and terrain were perfect for year-round training. The community had supported nearby Camp Wadsworth with enthusiasm during World War I, and had fought unsuccessfully to make it a permanent installation. The military reservation was named "Camp Croft" in honor of Major General Edward Croft (1874-1938), a South Carolinian who had served with distinction as an officer in World War I and retired as Chief of Infantry. It was located on the Southern Railroad about five miles southeast of Spartanburg. Camp Croft Infantry Replacement Training Center (IRTC) was officially activated on January 10, 1941, as a part of the Fourth Service Command, with housing for some 20,000 trainees and support personnel. It served the War Department for the next four years-plus as one of the Army's principal Infantry Replacement Training Centers (IRTCs) and as a prisoner of war (POW) camp. The young men who came to Spartanburg and Camp Croft were, for the most part, from New York, Pennsylvania, and New England. They arrived in groups of 16,000, were introduced to Army discipline, food and drill sergeants, and began the standard 13-week cycle of basic training. They fired M-1 rifles, Browning Automatic Rifles, anti-tank rockets, and infantry mortars on numerous training ranges located to the south of the cantonment area. They ran obstacle and fit-tofight courses, trained to fight in a chemical environment using the camp's gas chambers and gas obstacle course and even conducted amphibious warfare training using real explosives/explosions to best simulate war. Once they left Camp Croft, they joined units to fight battles all around the world, e.g. North Africa and Italy; Normandy and the Rhine; and New Guinea and the Philippines.



Public Libraries, 151 S. Church Street, Spartanburg, SC 29306.



October 2005

Photo taken by Joseph Peter Pizzimenti, donated to Spartanburg County

PROJECT LOCATION



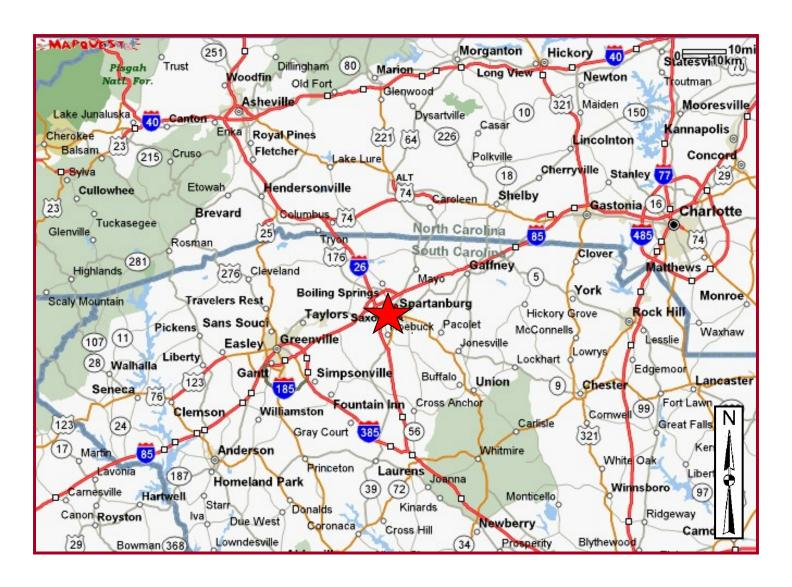
Photo Sources: www.schistory.net/campcroft

The study area is located in Spartanburg County, approximately 5 miles SE of Spartanburg, South Carolina.







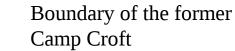


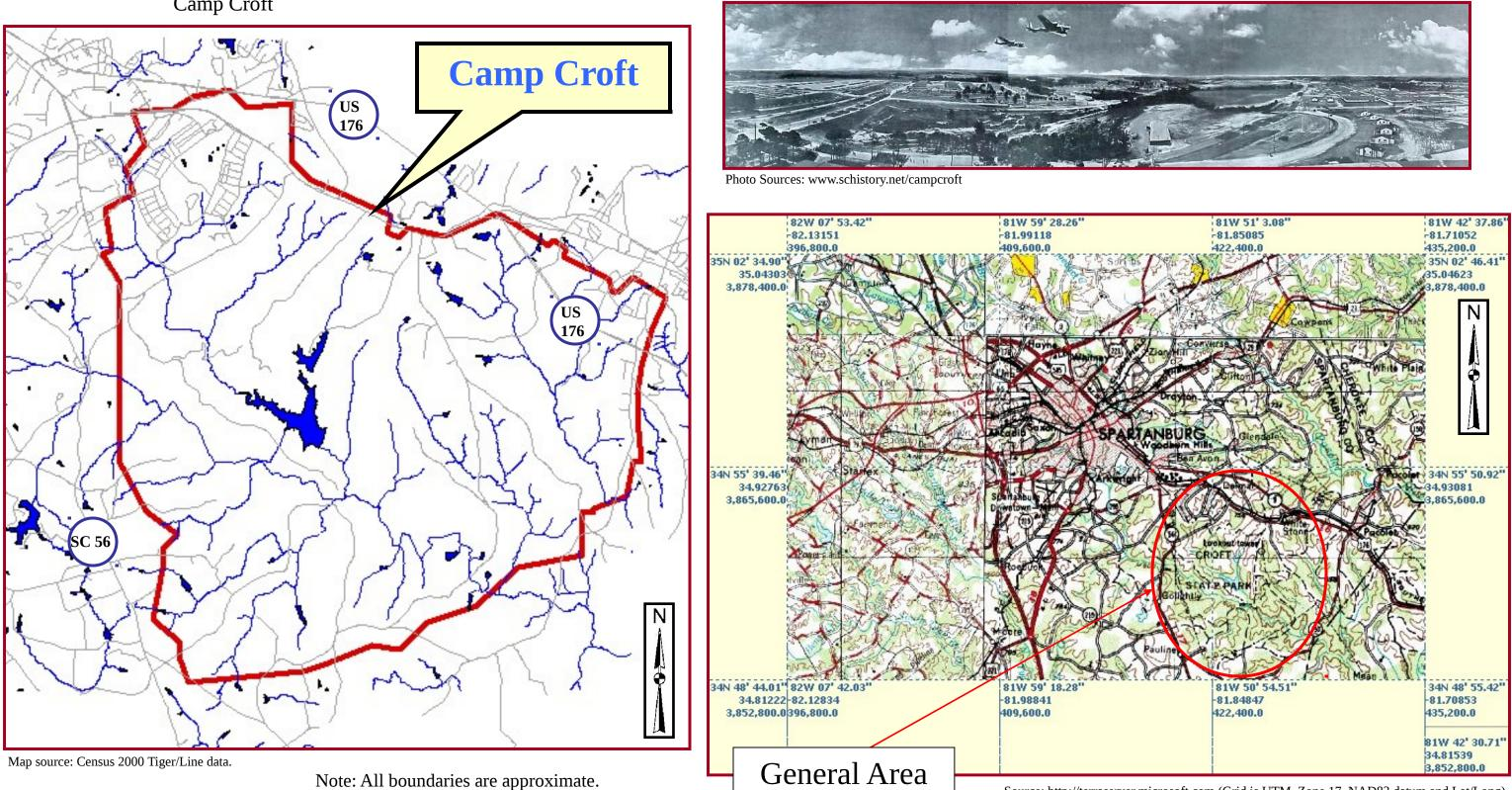


FORMER CAMP CROFT ARMY TRAINING FACILITY, SPARTANBURG, S.C.

Photo Sources: www.schistory.net/campcroft

PROJECT AREA MAP







FORMER CAMP CROFT ARMY TRAINING FACILITY, SPARTANBURG, S.C.

Source: http://terraserver.microsoft.com (Grid is UTM, Zone 17, NAD83 datum and Lat/Long)

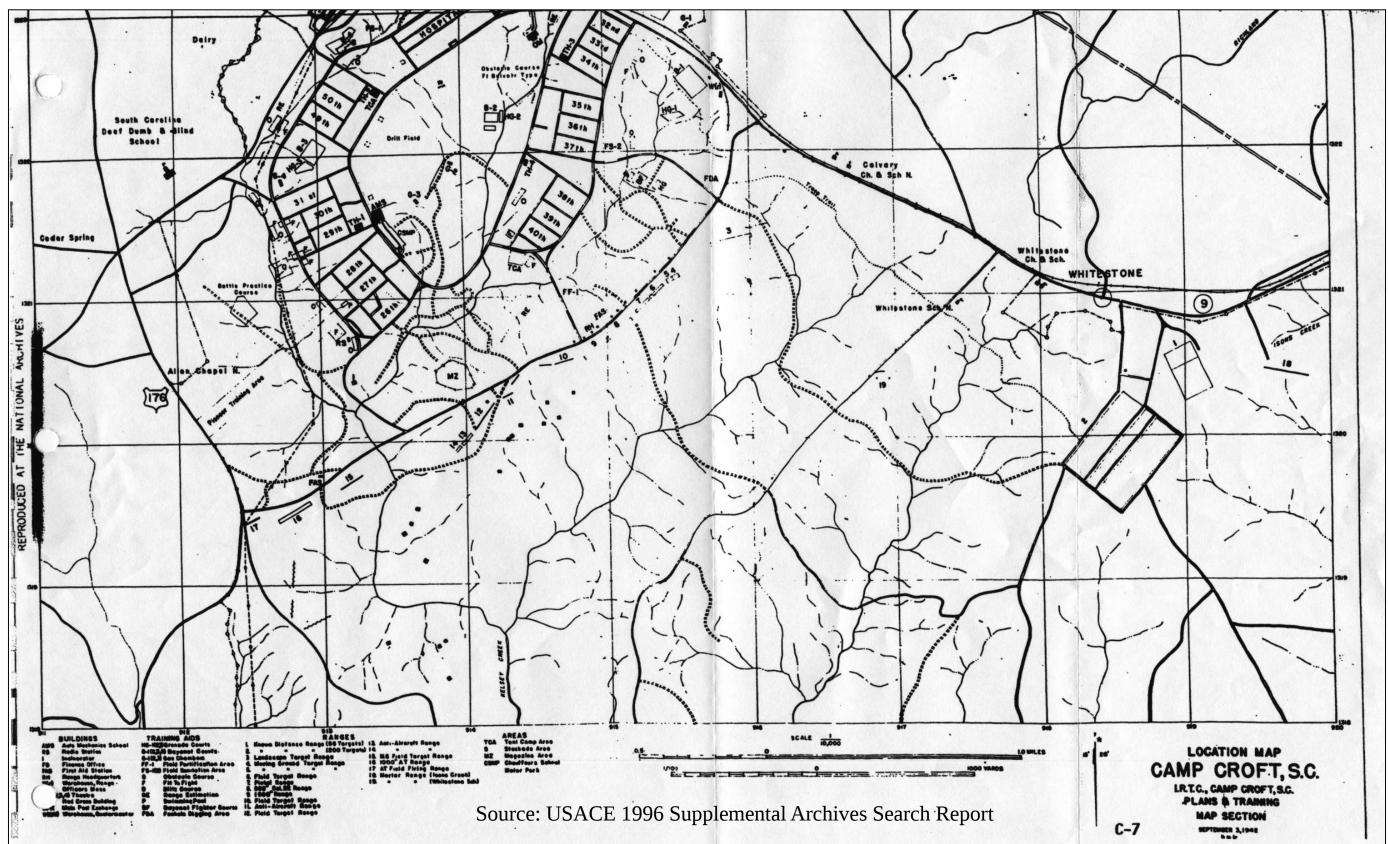
SELECTED 1942 MAP FEATURES ATOP AERIAL PHOTOS



FORMER CAMP CROFT ARMY TRAINING FACILITY, SPARTANBURG, S.C.

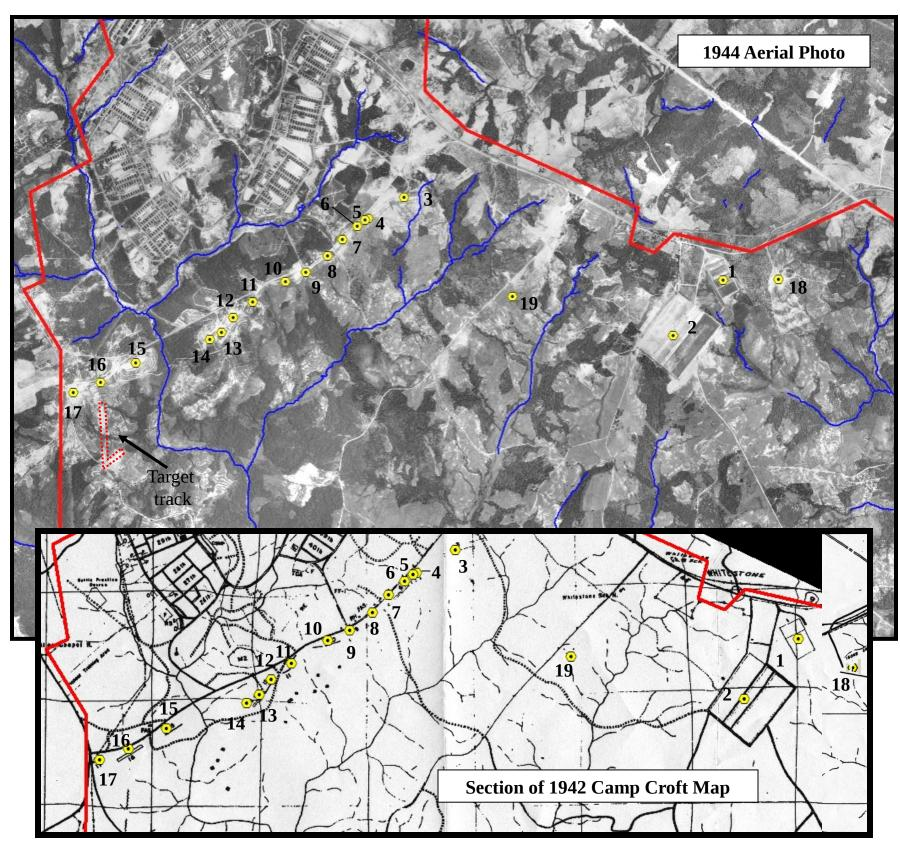


Range and Training Areas - 1942 Map



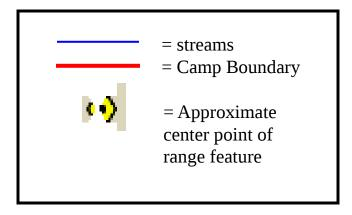


Range Areas - 1942 Map Features Atop 1944 Aerial Photo

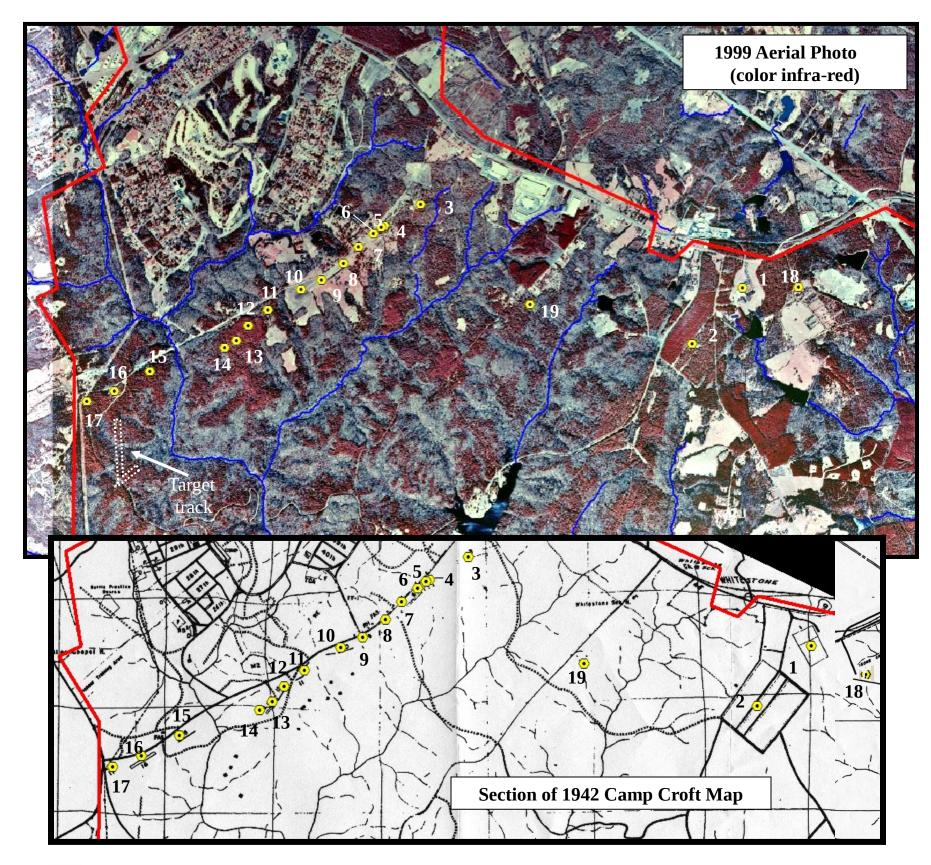


	1942 Map Feature Legend
Feature #	Range Type
1	Known Distance Range (50 targets)
2	Known Distance Range (200 targets)
3	Landscape Target Range
4	Moving Ground Target Range
5	Moving Ground Target Range
6	Field Target Range
7	Pistol Range
8	500" Cal. 22 Range
9	1000" Range
10	Field Target Range
11	Anti-aircraft Range
12	Field Target Range
13	Anti-aircraft Range
14	Anti-aircraft Range
15	MG Field Target Range
16	1000" Anti-tank Range
17	Anti-tank Field Firing Range
18	Mortar Range (Isons Creek)
19	Mortar Range (Whitestone School)



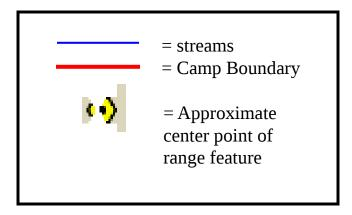


Range Areas - 1942 Map Features Atop 1999 Aerial Photo

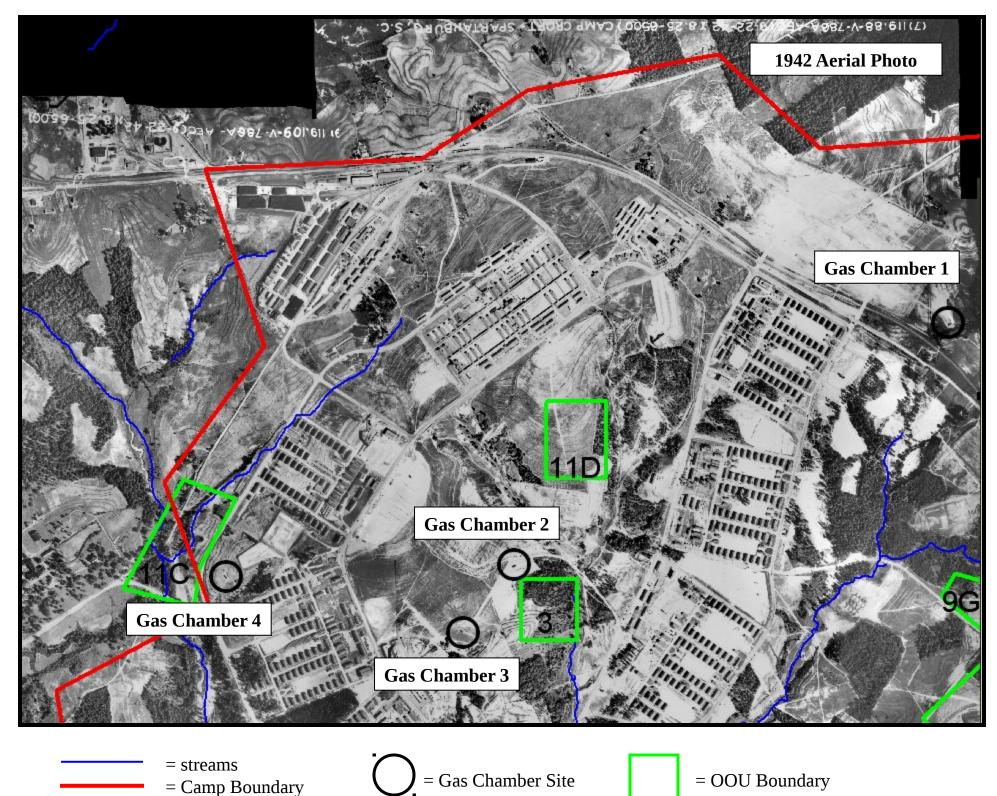


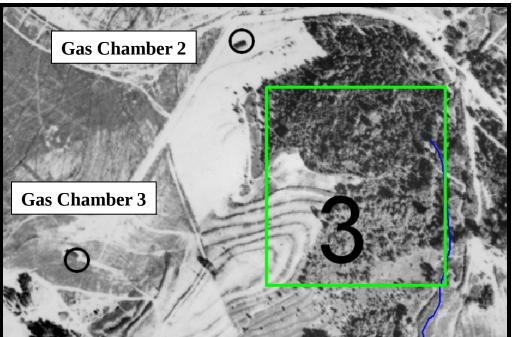
	1942 Map Feature Legend
Feature #	Range Type
1	Known Distance Range (50 targets)
2	Known Distance Range (200 targets)
3	Landscape Target Range
4	Moving Ground Target Range
5	Moving Ground Target Range
6	Field Target Range
7	Pistol Range
8	500" Cal. 22 Range
9	1000" Range
10	Field Target Range
11	Anti-aircraft Range
12	Field Target Range
13	Anti-aircraft Range
14	Anti-aircraft Range
15	MG Field Target Range
16	1000" Anti-tank Range
17	Anti-tank Field Firing Range
18	Mortar Range (Isons Creek)
19	Mortar Range (Whitestone School)






Gas Chamber Sites - 1942 Map Features Atop 1942 Aerial Photo

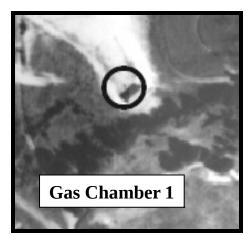







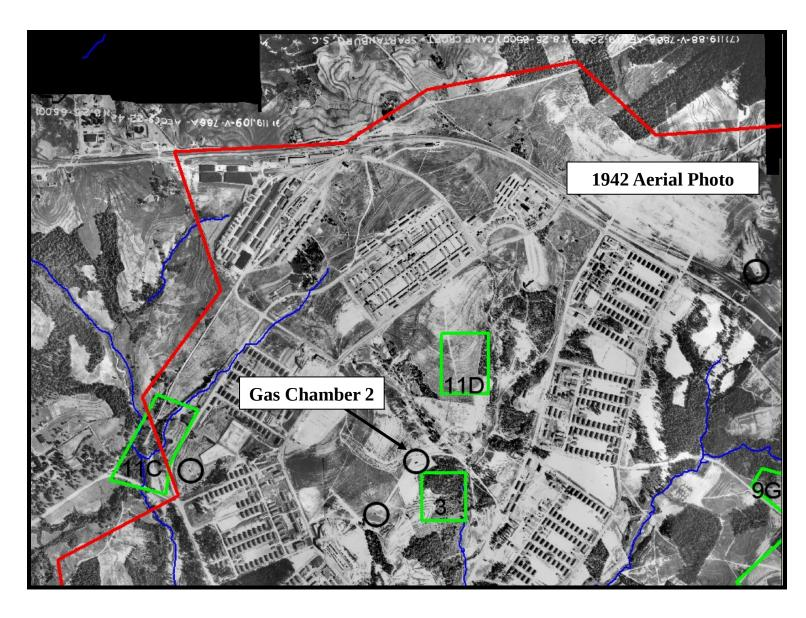


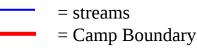
FORMER CAMP CROFT ARMY TRAINING FACILITY, SPARTANBURG, S.C.



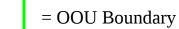


Gas Chamber Sites –1942 Aerial Photo and Ground Photo (Gas Chamber #2)










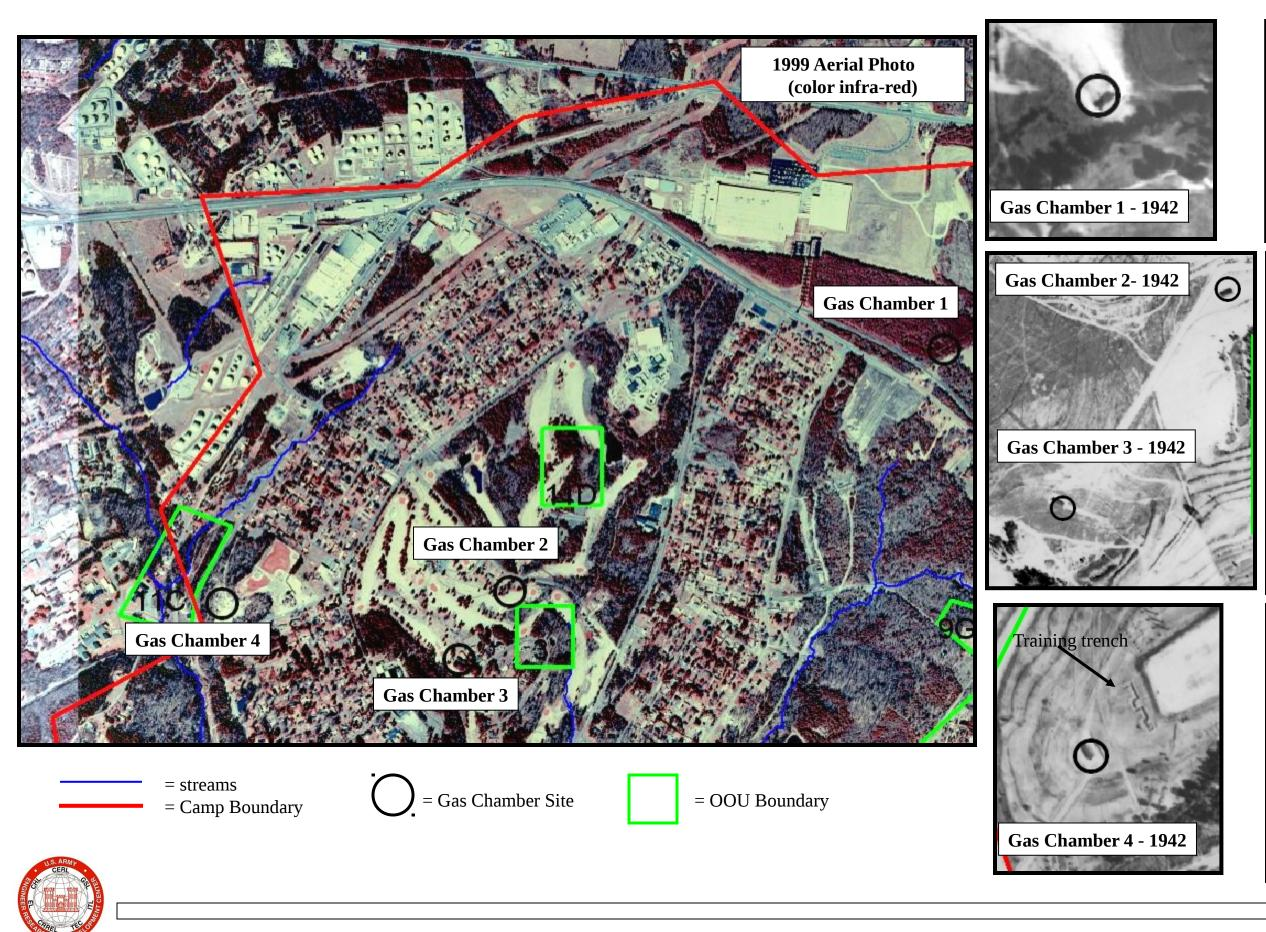







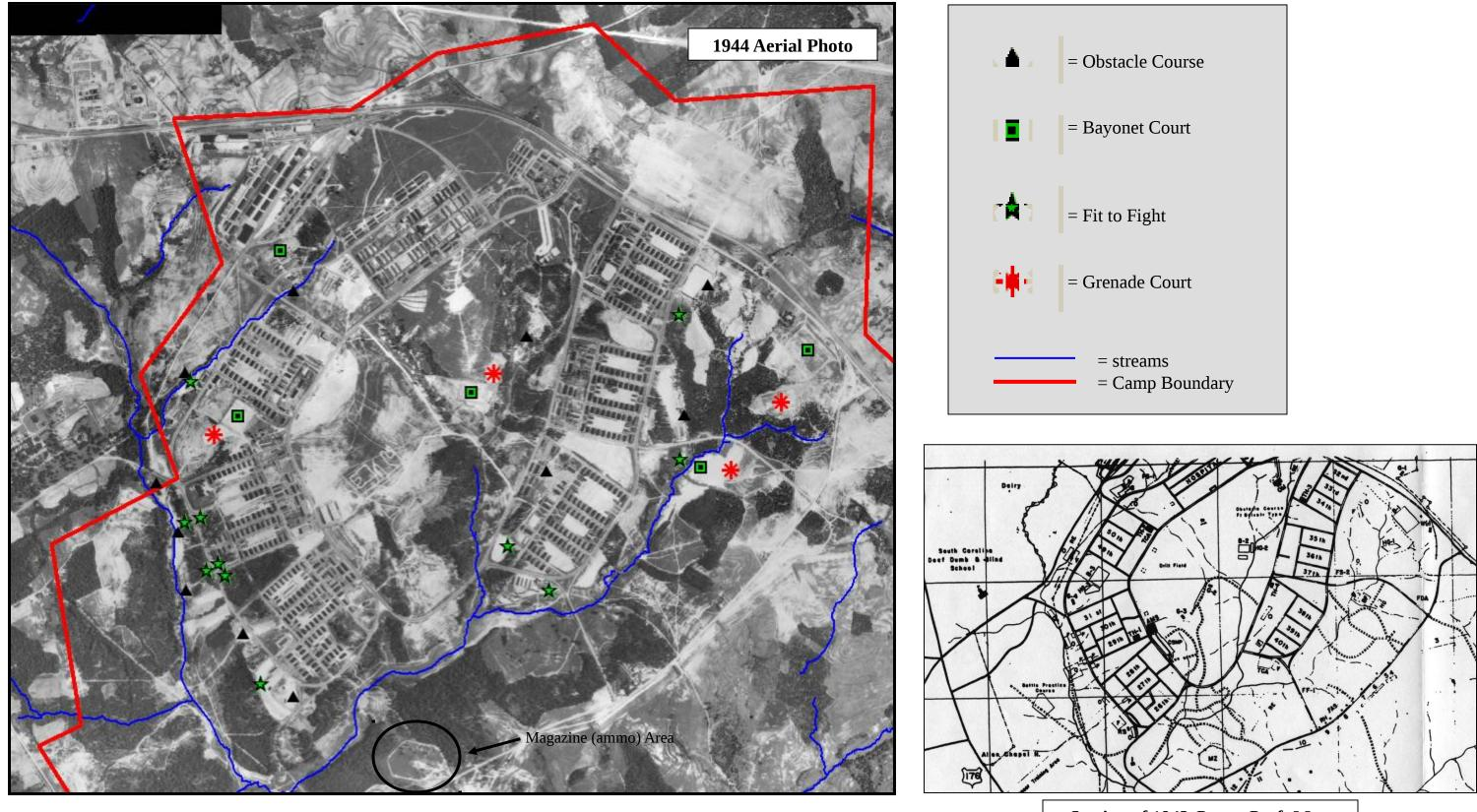
Source: http://www.schistory.net/campcroft/pizz/page21.html

Gas Chamber Sites - 1942 Map Features Atop 1999 Aerial Photo





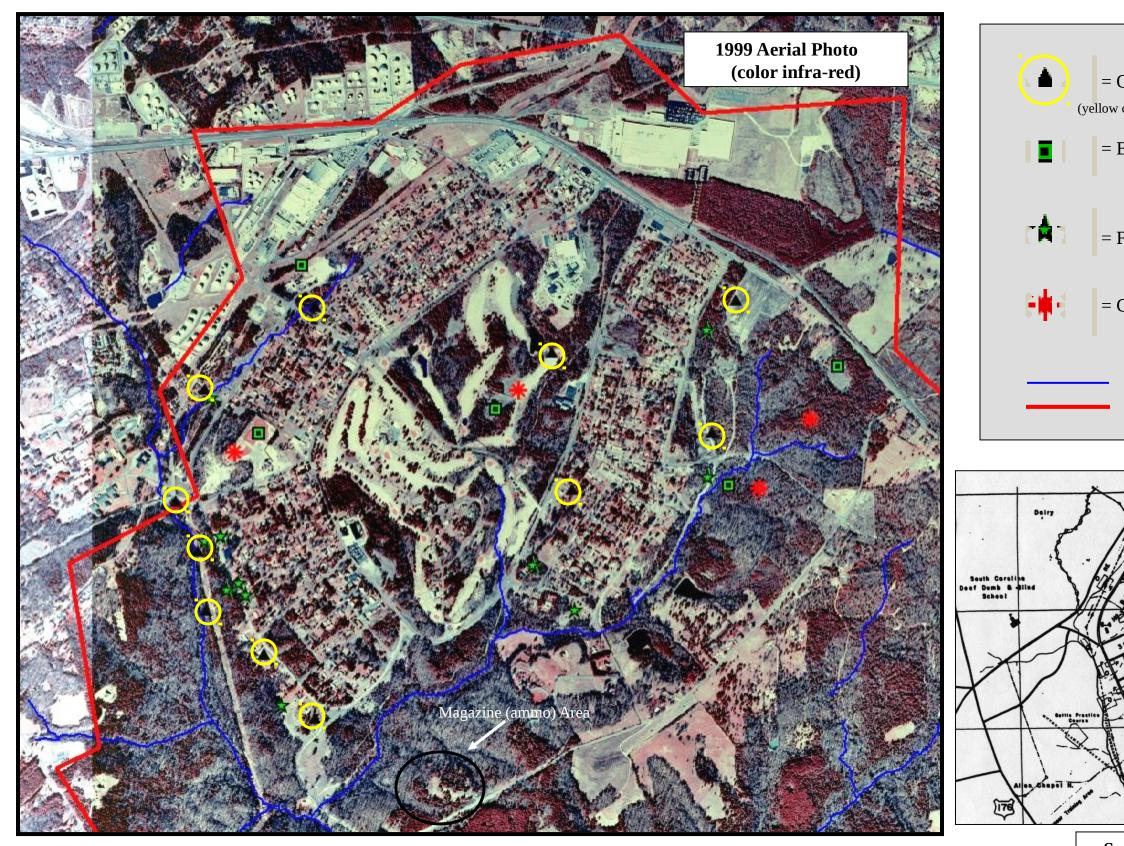
Training Area Sites - 1942 Map Features Atop 1944 Aerial Photo





Section of 1942 Camp Croft Map

Training Area Sites - 1942 Map Features Atop 1999 Aerial Photo





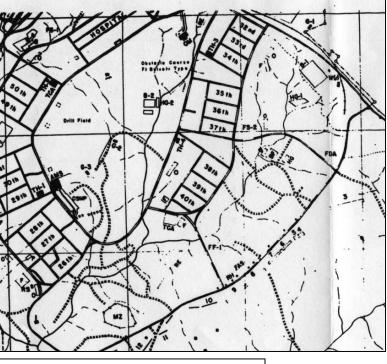
= Obstacle Course (yellow circle used to highlight feature)

= Bayonet Court

= Fit to Fight

= Grenade Court

= streams = Camp Boundary



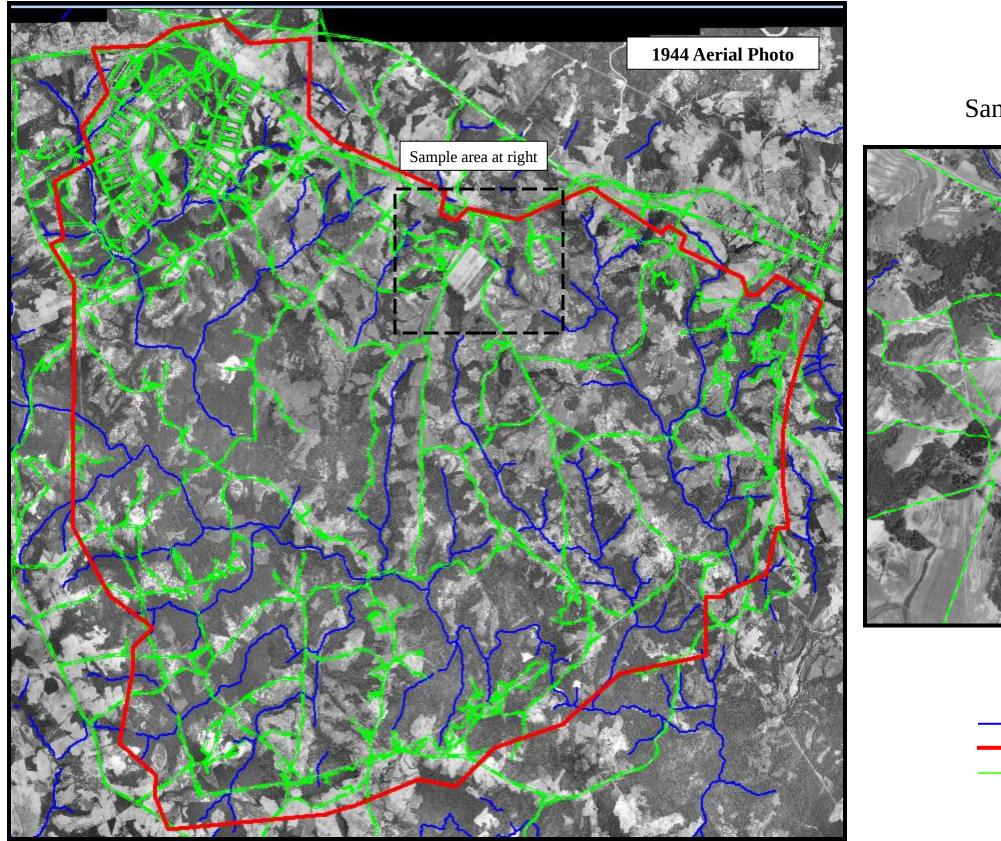
Section of 1942 Camp Croft Map

1944 ROAD AND TRAIL NETWORK ATOP AERIAL PHOTOS



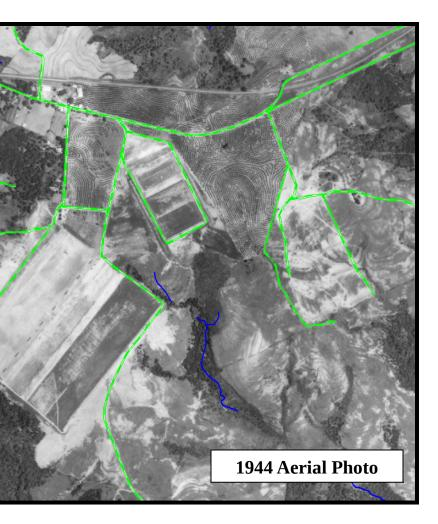


Historical Road Network - 1944 Roads Atop 1944 Aerial Photo



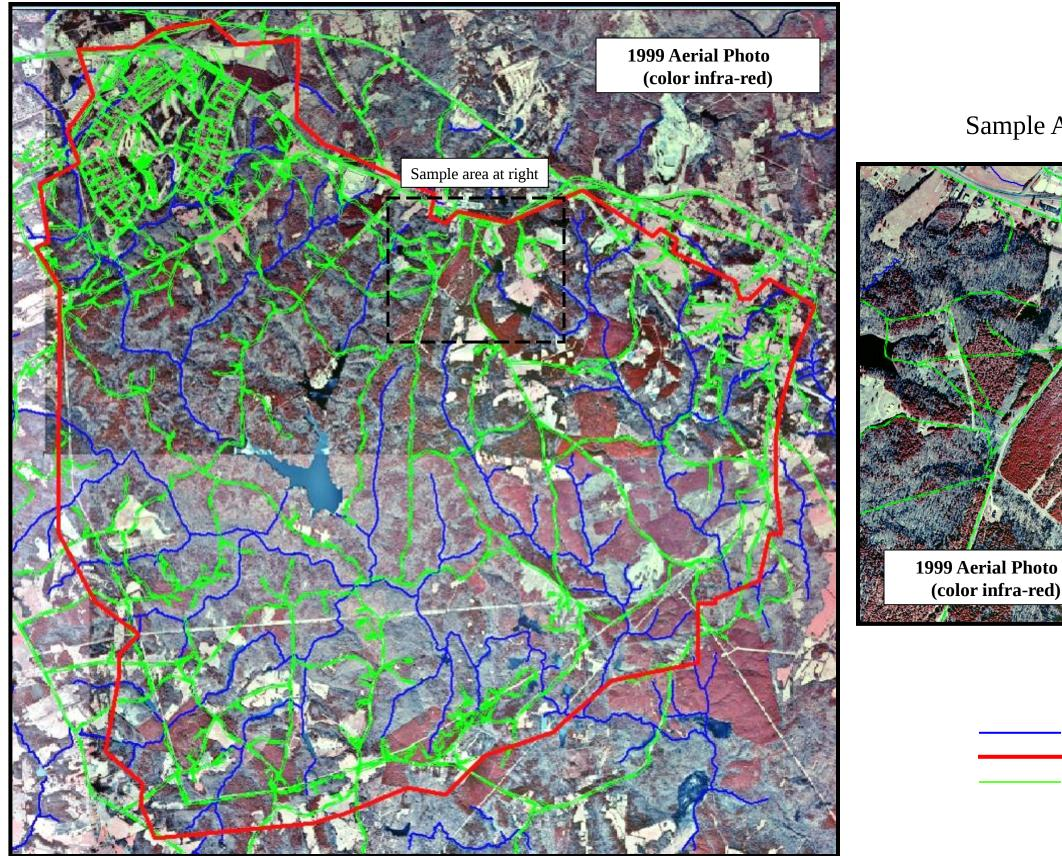


Sample Area –roads and trails.



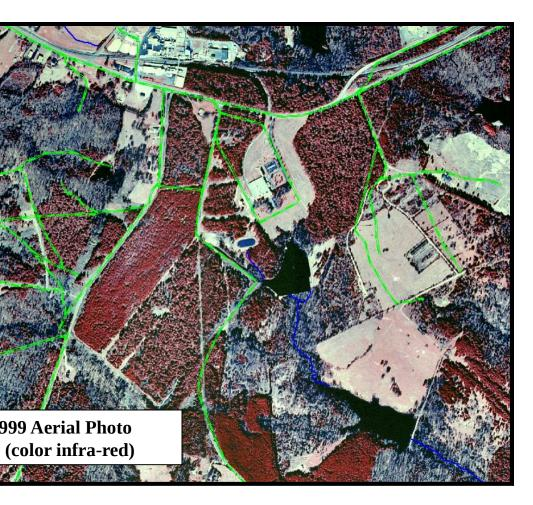
- = streams
- = Camp Boundary
- = 1944 roads

Historical Road Network - 1944 Roads Atop 1999 Aerial Photo





Sample Area –1944 roads and trails.



- = streams
- = Camp Boundary
- = 1944 roads



Photo Sources: www.schistory.net/campcroft



FINDINGS



Photo Sources: www.schistory.net/campcroft

Photo Sources: www.schistory.net/campcroft

HISTORICAL PHOTO ANALYSIS



FORMER CAMP CROFT ARMY TRAINING FACILITY, SPARTANBURG, S.C.

Page 19

HISTORICAL PHOTO ANALYSIS




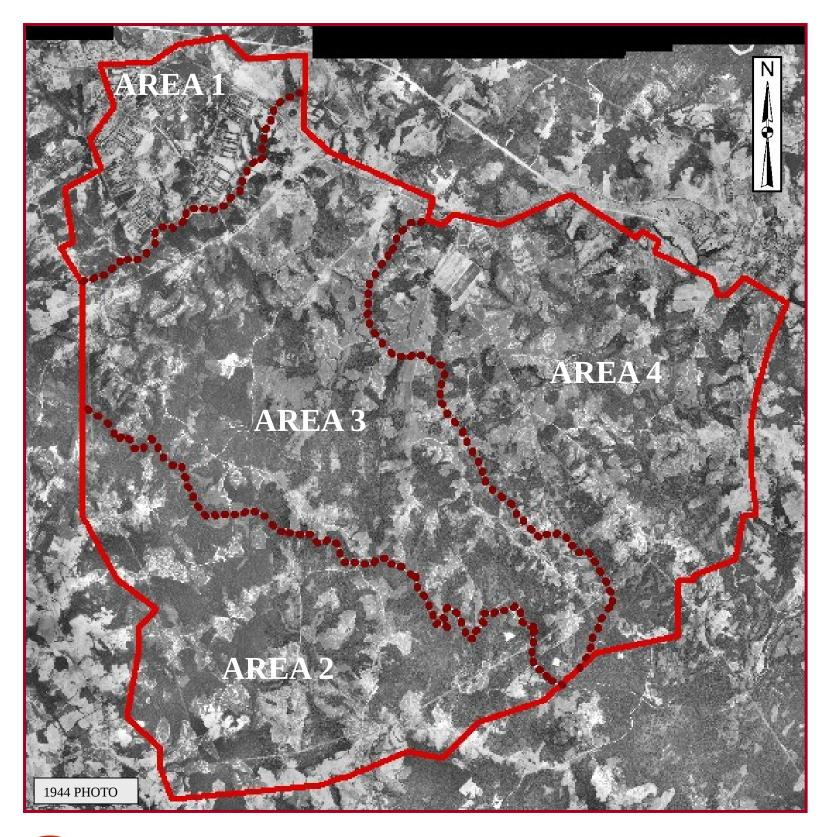
Photo Sources: www.schistory.net/campcroft

Photo Analysis Note: The analyses presented on the following pages will show varying areas of disturbed ground as identified from historical aerial photography. The descriptions applied to these disturbed areas (pits, craters, disturbed ground, circle features and ground scars for example) are based on many factors such as association with training or range areas, density of features, reflectance of the objects observed, size and pattern. A circle feature is more descriptive than referring to a small white dot for example. A dense area of such features can be indicative of ordnance training on former military bases, but <u>it is possible</u> that other activities created these features (holes dug for training or tree stump features for example).

As such, it is possible that areas of potential ordnance contamination exist in areas that are identified as pits, craters, disturbed ground, circle features and ground scars. Further field investigation will be required to determine if the areas are potentially hazardous sites (some may not be hazardous).



AREA REFERENCE GUIDE



FOR EASE OF USE AND CONTINUITY OF THIS PRESENTATION, THE FORMER CAMP CROFT ARMY TRAINING FACILITY IS BROKEN INTO FOUR AREAS, AS DENOTED ON THIS PAGE. AREAS WERE DIVIDED ALONG STREAMS. THERE ARE SECTIONS WHERE THE DIVIDING LINE DIVERGES AND CROSSES A RIDGE INSTEAD OF FOLLOWING SPECIFIC STREAMS.

EACH SECTION IS PRESENTED SEPARATELY AND CONTAINS WITHIN IT: AN OVERVIEW OF THE SECTION, CLOSE-UPS OF SELECTED FEATURES, AND A TIME-SEQUENCE PRESENTATION OF SELECTED FEATURES.

- CAMP BOUNDARY ----- AREA BORDERS

Note: All boundaries are approximate.



Photo Sources: www.schistory.net/campcroft

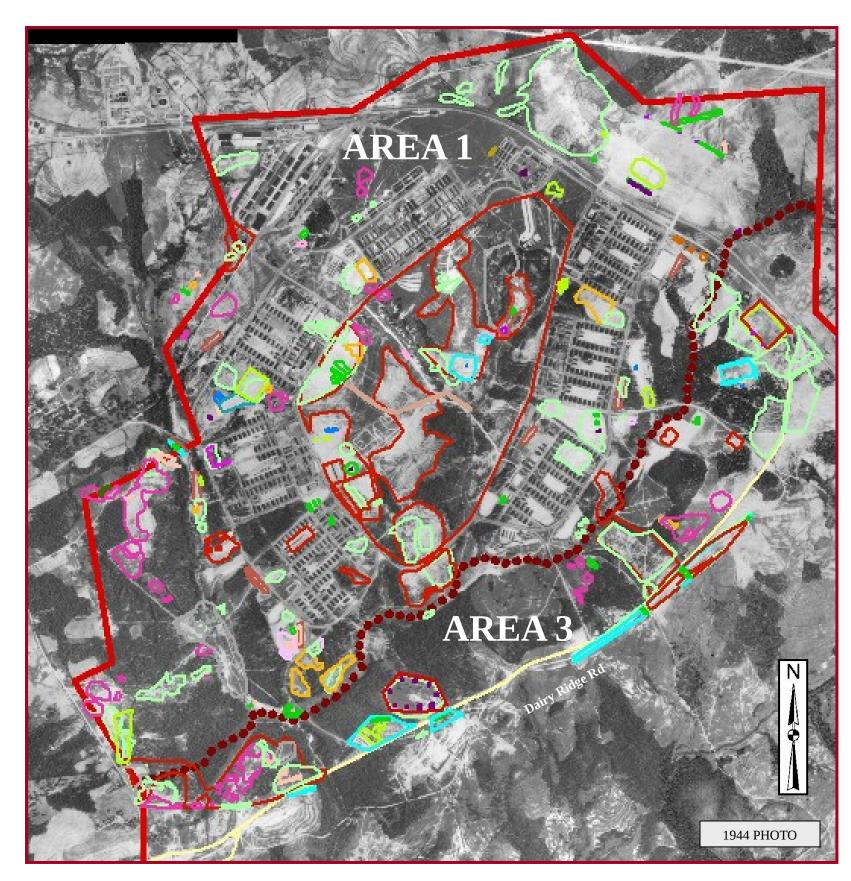








AREA 1 – OVERVIEW OF ALL FEATURES



All of the features found during analysis of the five photo years are displayed on this 1944 photo.







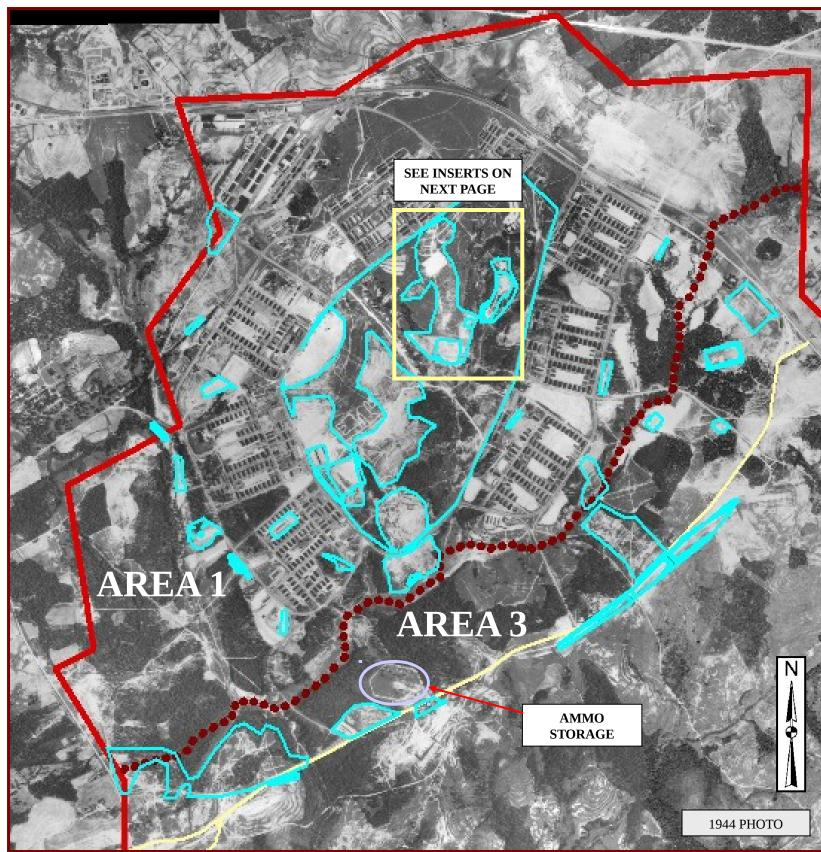
LEGEND **CAMP BOUNDARY** AREA BORDERS

FEATURES LEGEND

. ŧเก ntr ∈8 เฉ.∖.a e+: strowel tit alamen o a pórti Calantee 14 ee al त्र श्रीर⊭्त Titura elatés, nuses e ≫countre li⊖naur ti 000 inn≞s on≣ts sas: Chrindbe Missis are i >Kesiziselisanig HEARD SEE maakt Oir tterebij platon de ditivistretinàs. dbjest dbenhoeel platers) Juan Stansac ₹≴∳ristanıre. ៅលា ចំណែ inse f HEIT CARE 0.02.01

NOTE: For details on each feature polygon, refer to the data within the GIS data (ESRI Shape File Format) on the accompanying DVD. This will provide information on the feature type, a UTM coordinate and remarks as appropriate. Select features will be presented in this report.

AREA 1 – FIELD TRAINING AREAS RANGES, TRAINING AREAS, OBSTACLE COURSES, AND TARGETS DISPLAYED AS A GROUP





RANGES, TRAINING AREAS, OBSTACLE COURSES, AND TARGETS ARE CONSOLIDATED AND DISPLAYED AS ONE GROUP CALLED "FIELD TRAINING AREAS". THE LOCATION OF MANY OF THESE FEATURES IS SUPPORTED BY ANCILLARY DATA.

SEE THE FOLLOWING PAGE (S) FOR AN EXPLANATION OF THE INSERTS USED TO DISPLAY EXAMPLES OF THESE ANALYZED FEATURES.



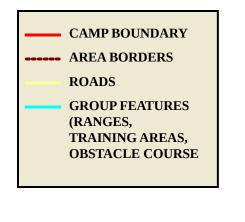
CAMP BOUNDARY AREA BORDERS GROUP FEATURES TRAINING AREAS,

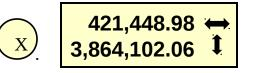
AREA 1 – FIELD TRAINING AREAS – SELECTED FEATURES RANGES, TRAINING AREAS, OBSTACLE COURSES, AND TARGETS DISPLAYED AS A GROUP

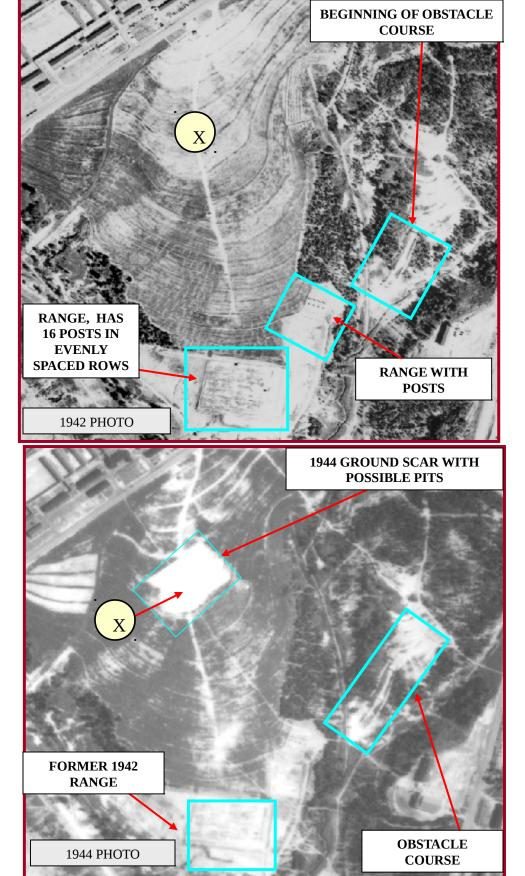


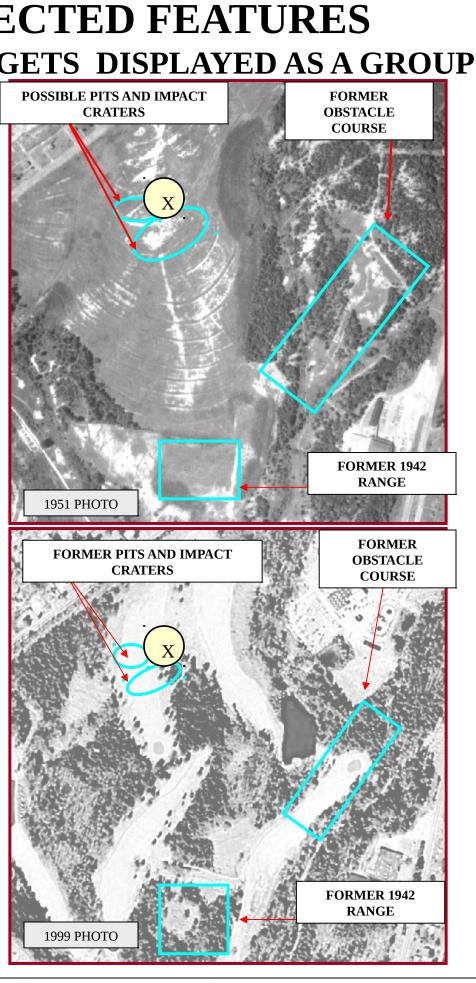
LOCATION MAP

INSERTS SHOW THE CHANGES SEEN IN FOUR SEPARATE YEARS OF AERIAL PHOTOS. AREA HAD SEVERAL USES FROM 1942 TO 1951.







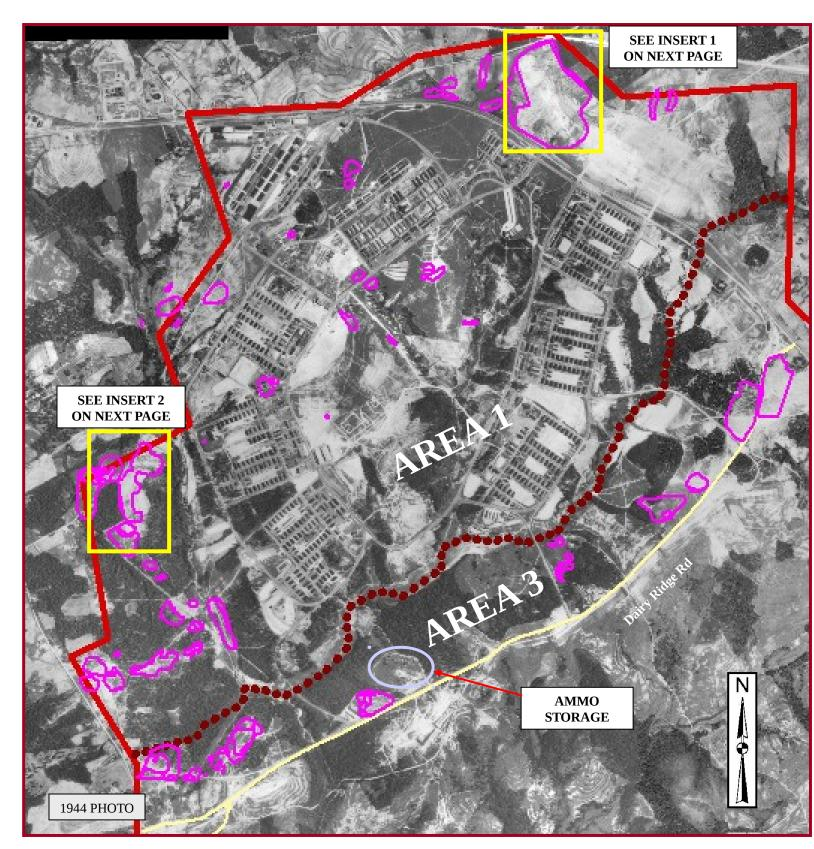




N

0

AREA 1 – CIRCULAR SHAPED FEATURES POSSIBLE IMPACT CRATERS, PITS, AND CIRCLE FEATURES DISPLAYED AS A GROUP





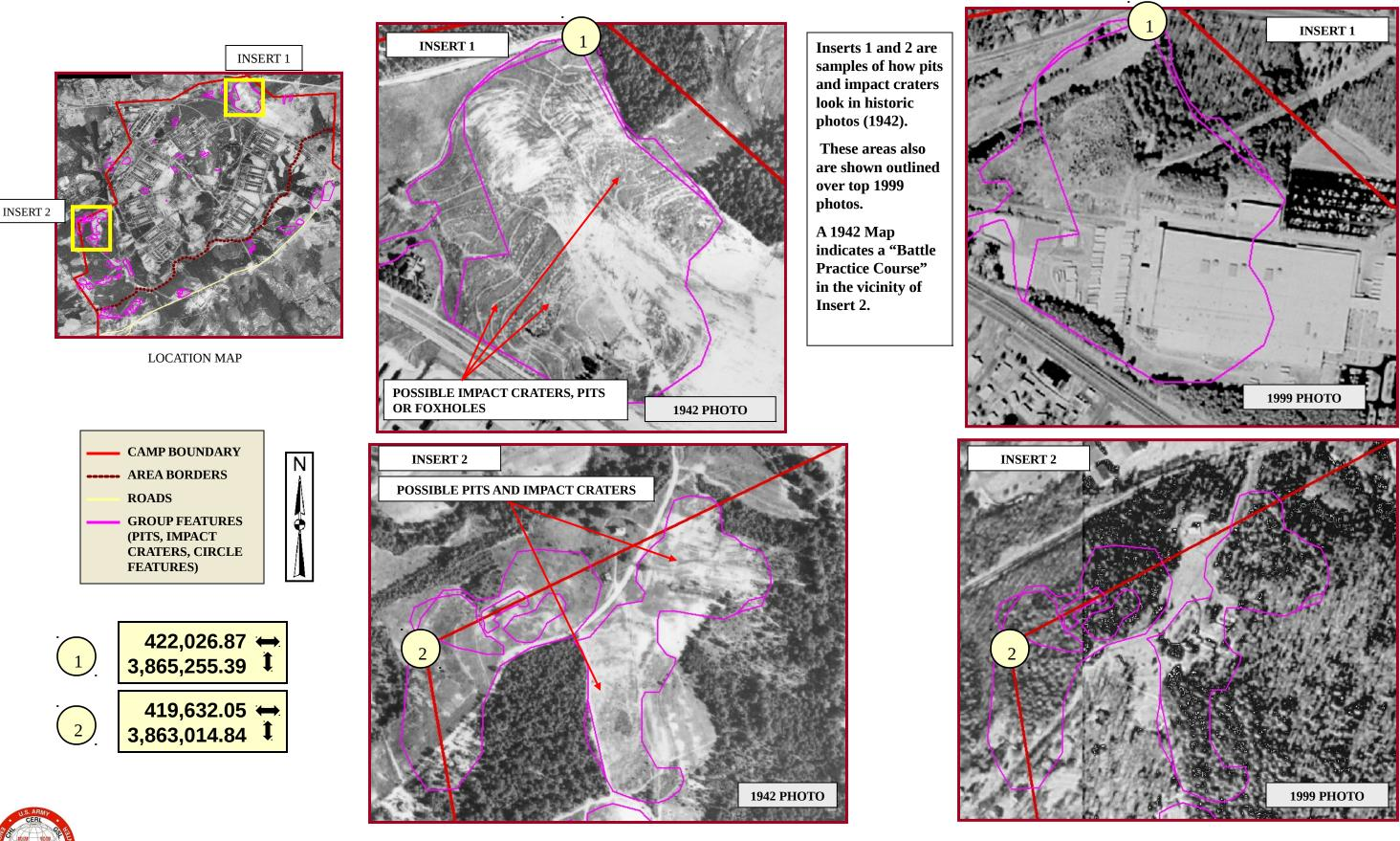
 CAMP BOUNDARY
 AREA BORDERS
ROADS
 GROUP FEATURES

(PITS, IMPACT CRATERS, CIRCLE FEATURES)

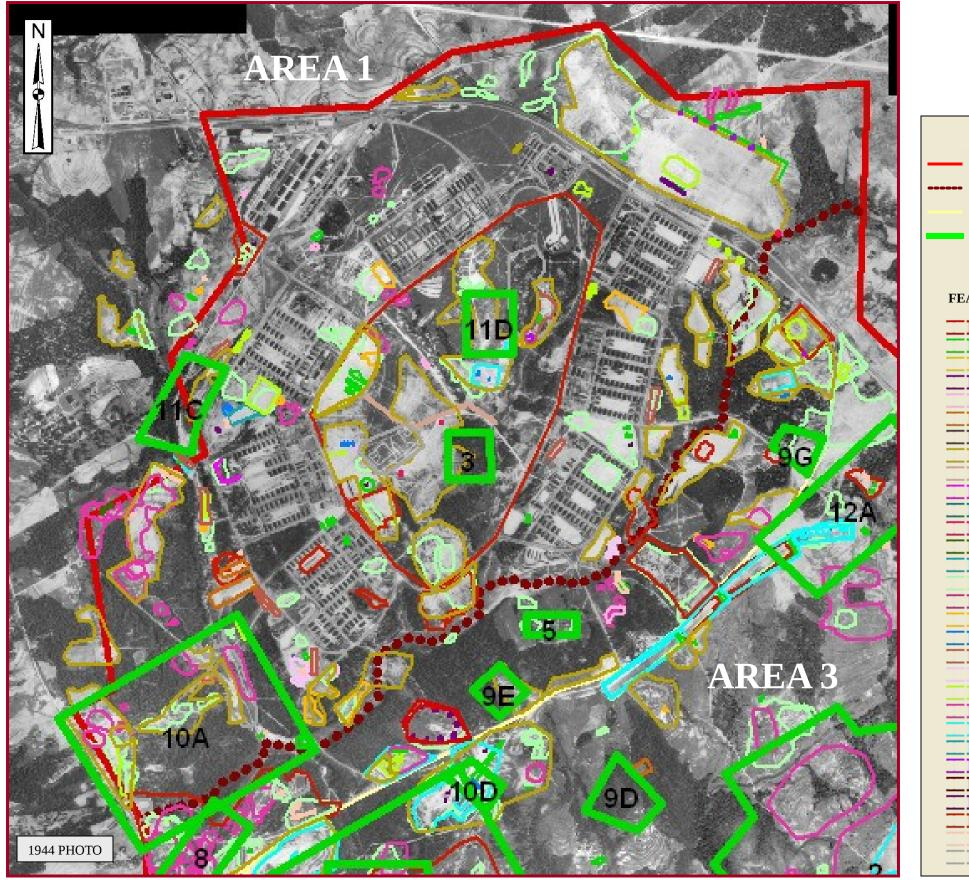
POSSIBLE IMPACT CRATERS, PITS AND CIRCLE FEATURES HAVE BEEN CONSOLIDATED AND DISPLAYED AS ONE GROUP CALLED "CIRCULAR SHAPED FEATURES". THESE FEATURES EXHIBIT SIMILAR PHOTO SIGNATURES BUT THE ORIGIN OR CAUSE FOR THE SIGNATURE MAY VARY. IMPACTS OF EXPLOSIVES CAN RESULT IN SIGNATURES THAT ARE ANALYZED AS PITS OR CIRCLE FEATURES.

SEE THE FOLLOWING PAGE (S) FOR AN EXPLANATION OF THE INSERTS USED TO DISPLAY EXAMPLES OF THESE ANALYZED FEATURES.

AREA 1 – CIRCULAR SHAPED FEATURES – SELECTED FEATURES POSSIBLE IMPACT CRATERS, PITS, AND CIRCLE FEATURES DISPLAYED AS A GROUP



AREA 1 – ALL FEATURES FOUND DISPLAYED WITH OOUs





LEGEND **CAMP BOUNDARY**

AREA BORDERS

ROADS

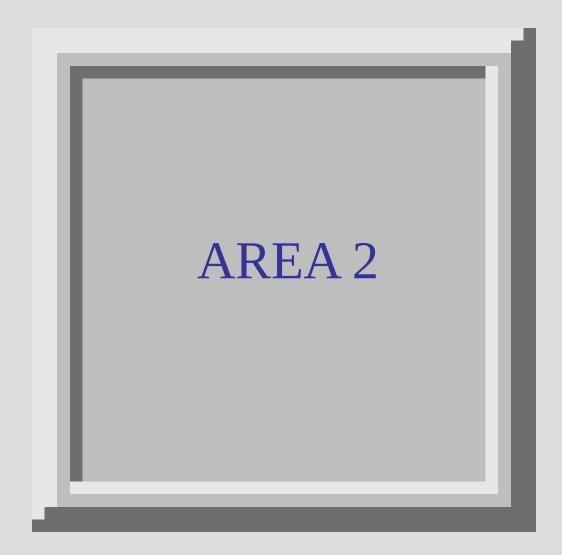
ORDNANCE **OPERABLE UNIT** (**OOU**)

FEATURES LEGEND

tin ntr ∈8tona e÷ 518 T - T sor ow li'i' sus ii chim A REPORT OF A DOME. Ala amaka b≢ena i त्र स्रोत्तर ⇔ Ticos हो¤े. : 100 हा ≥kaunte konunti XODE **n** 🖙 👘 innais senirts sast thurdbe. HERE'S THE I ⇒Kesizizelis anig ⇒∢ະນກສ⇒ອ⊴ະ mit part Cir II (ref) plator de ditivizaciones dbjest dbervicee) planes Jurn Stoceac Hinne s àiti g <រដ≣់ដែរដោត(re រៅលា ០ លេខ ខ inset. ww e LEBIT PARE ារសហព i wat osei in Neokoe

214

NOTE: For details on each feature polygon, refer to the data within the GIS data (ESRI Shape File Format) on the accompanying DVD. This will provide information on the feature type, a UTM coordinate and remarks as appropriate. Select features will be presented in this report.

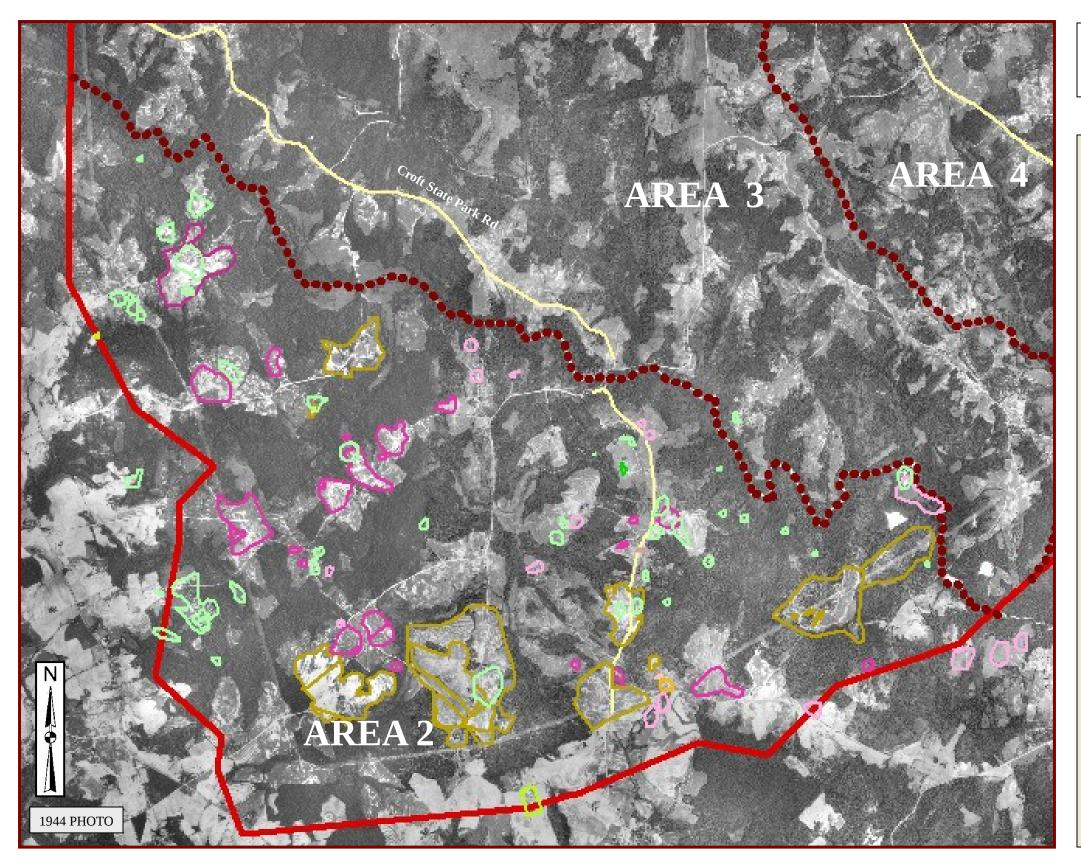




FORMER CAMP CROFT ARMY TRAINING FACILITY, SPARTANBURG, S.C.



AREA 2 – OVERVIEW OF ALL FEATURES





October 2005

All of the features found during analysis of the five photo years are displayed on this 1944 photo.

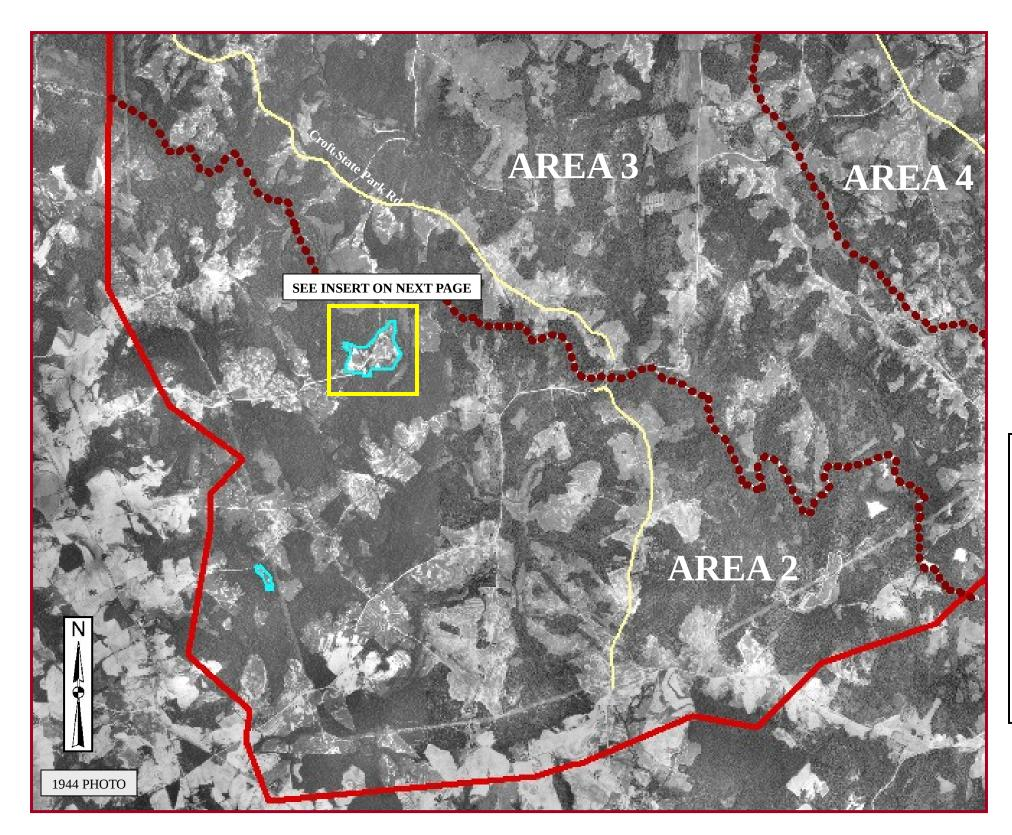
LEGEND **CAMP BOUNDARY AREA BORDERS** ROADS

FEATURES LEGEND

	I	אות הדר : Starlig e#:
	I	\$i≹T T
	Ι	tit⊤ow⊎lti*
		sis ii claite 💡
	I	alaren ola vor o
	I	úla arreis, b≠ena
		я ятко: Тірая евоў, шлоя
	Ι	×stucte ⊙naut:
	I) K 🗉 T
	I	() n : ::: (
	I	sinn⊈is keni t
	Ι	ses thundle :
	Ī	>¢iidizi≤ 3,4e i
	I	e estata e il sisti gi ⊝
		⇒ೇ⇒ುಗಡೆ ಂಡ≾ಿ
	I	maart 0 titeestij:
	Ι	nio un de ditivitaceana
	I.	Jbject
		Herrose Calerso
		uben Stocaac -
	I	Hime
	I	214
	I	s arti gi ci
	I	etiari≀r≬≵5
	I	sticht o trasis
	I	1.500 5(2.1
	Ι	LI WY O
	Ι	TEBRIT (AFRE)
		0.13.500
_	ľ	ANT COSE IN FORCE

NOTE: For details on each feature polygon, refer to the data within the GIS data (ESRI Shape File Format) on the accompanying DVD. This will provide information on the feature type, a UTM coordinate and remarks as appropriate. Select features will be presented in this report.

AREA 2 – FIELD TRAINING AREAS RANGES, TRAINING AREAS, OBSTACLE COURSES, AND TARGETS DISPLAYED AS A GROUP





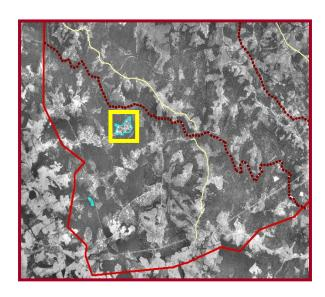
October 2005



RANGES, TRAINING AREAS, OBSTACLE COURSES, AND TARGETS ARE CONSOLIDATED AND DISPLAYED AS ONE GROUP CALLED "FIELD TRAINING AREAS". THE LOCATION OF MANY OF THESE FEATURES IS SUPPORTED BY ANCILLARY DATA.

SEE THE FOLLOWING PAGE (S) FOR AN EXPLANATION OF THE INSERTS USED TO DISPLAY EXAMPLES OF THESE ANALYZED FEATURES.

AREA 2 – FIELD TRAINING AREAS – SELECTED FEATURES RANGES, TRAINING AREAS, OBSTACLE COURSES, AND TARGETS DISPLAYED AS A GROUP



LOCATION MAP

INSERTS SHOW THE CHANGES SEEN IN FOUR SEPARATE YEARS OF AERIAL PHOTOS.

CAMP BOUNDARYAREA BORDERS

GROUP FEATURES


TRAINING AREAS, OBSTACLE COURSE


421,990.45 👄

3,857,380.94

ROADS

(RANGES,



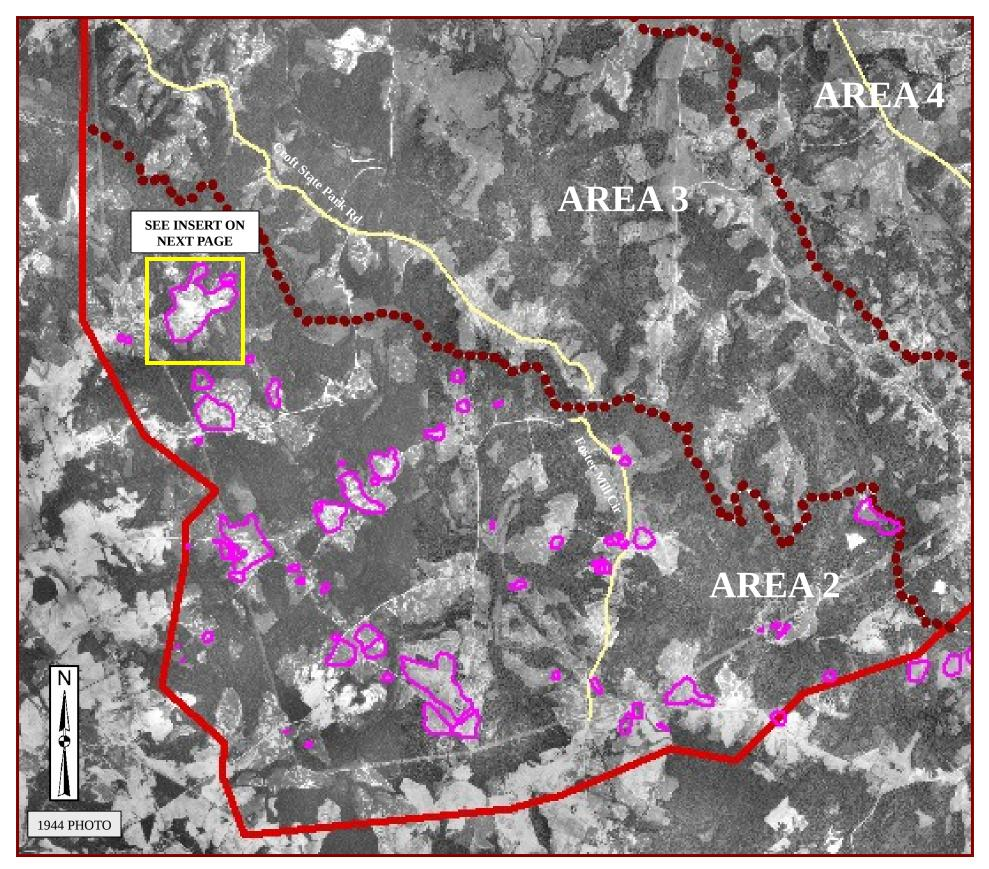




Χ

Ν

AREA 2 – CIRCULAR SHAPED FEATURES POSSIBLE IMPACT CRATERS, PITS, AND CIRCLE FEATURES DISPLAYED AS A GROUP



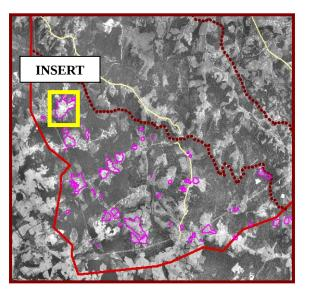


 CAMP BOUNDARY
AREA BORDERS
ROADS
GROUP FEATURES (PITS, IMPACT CRATERS, CIRCLE FEATURES)

POSSIBLE IMPACT CRATERS, PITS AND CIRCLE FEATURES HAVE BEEN CONSOLIDATED AND DISPLAYED AS ONE GROUP CALLED "CIRCULAR SHAPED FEATURES". THESE FEATURES EXHIBIT SIMILAR PHOTO SIGNATURES BUT THE ORIGIN OR CAUSE FOR THE SIGNATURE MAY VARY. IMPACTS OF EXPLOSIVES CAN RESULT IN SIGNATURES THAT ARE ANALYZED AS PITS OR CIRCLE FEATURES.

SEE THE FOLLOWING PAGE (S) FOR AN EXPLANATION OF THE INSERTS USED TO DISPLAY EXAMPLES OF THESE ANALYZED FEATURES.

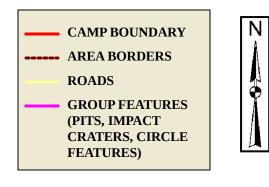
AREA 2 – CIRCULAR SHAPED FEATURES – SELECTED FEATURES POSSIBLE IMPACT CRATERS, PITS, AND CIRCLE FEATURES DISPLAYED AS A GROUP



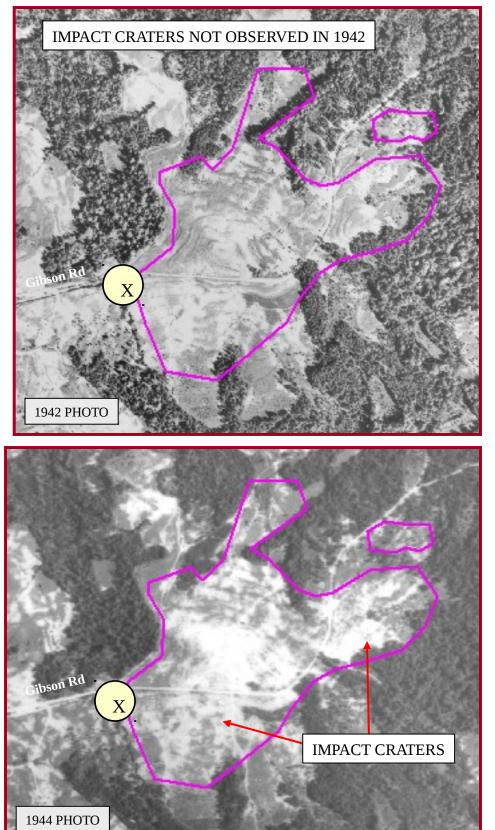
LOCATION MAP

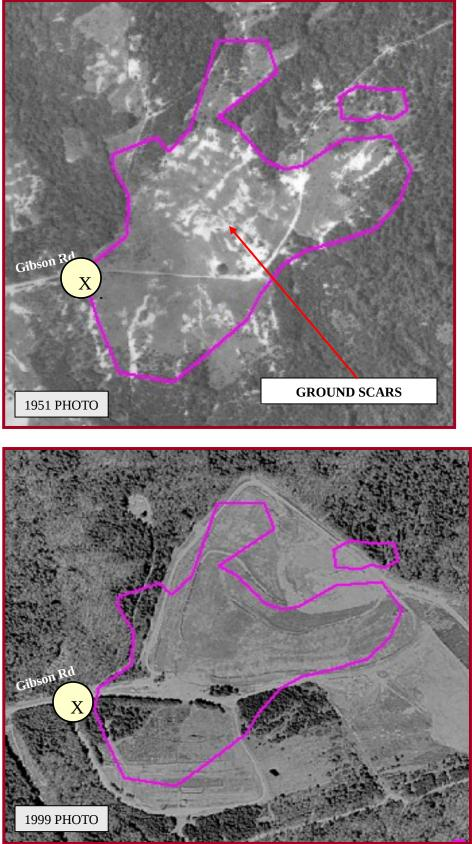
Inserts are samples of how ground features change from one photo year to next. Impact Craters are first observed in 1944 photos. They are seen as ground scars in 1951 photos.

The area is outlined over top 1999 photos.



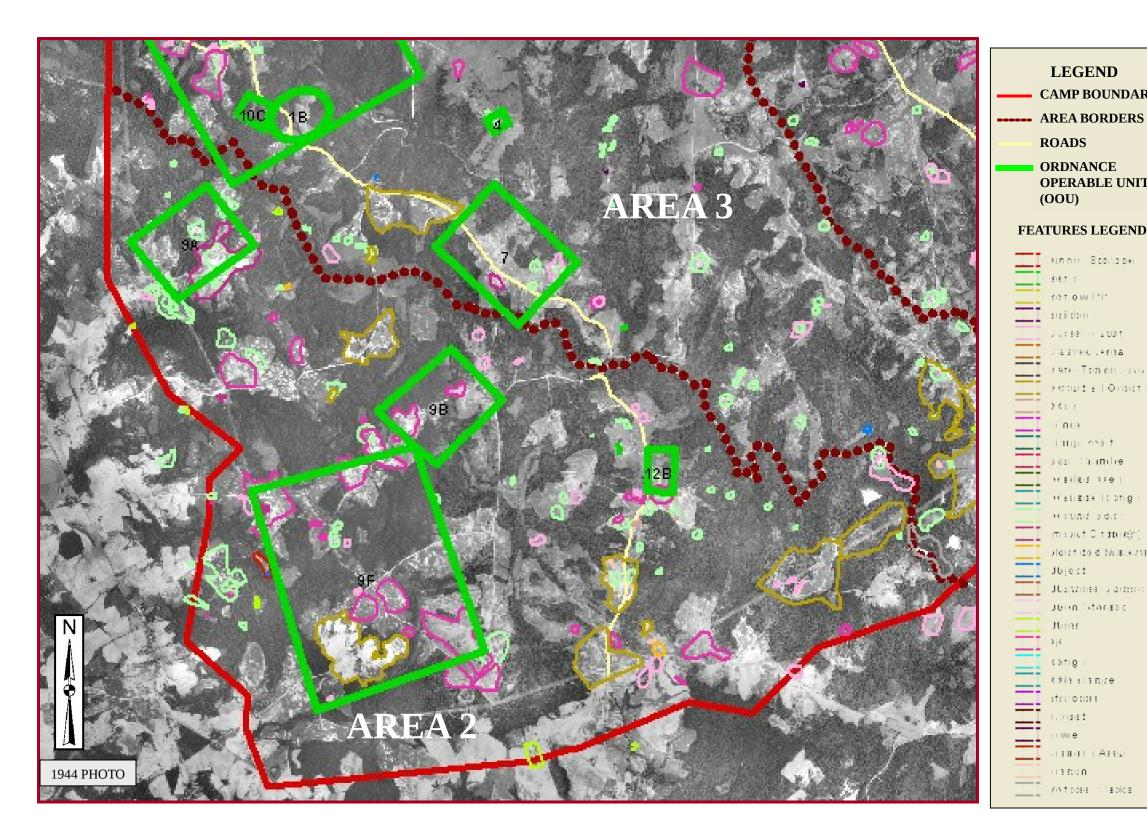








AREA 2 – ALL FEATURES FOUND DISPLAYED WITH OOUs





October 2005

LEGEND

CAMP BOUNDARY

OPERABLE UNIT

FEATURES LEGEND

. พ.ศ. ก.ศ. (8 ธอก) อ.ษ.(

ACCERS OF SUCC la america de la cala त्र श्रीम⇔**Т एक हो**के, 1000 र ≯dautelonauti

innes semi to sa≞⊂thundbe. >€ER|£IS RFO | ⇒< ±si±i± i simig ∺ะแกญ่ ∋อสะ maakt Ciritteebij ola un de al timesema e Destricted a alesso

€£06 iCange

ATTENT PARES

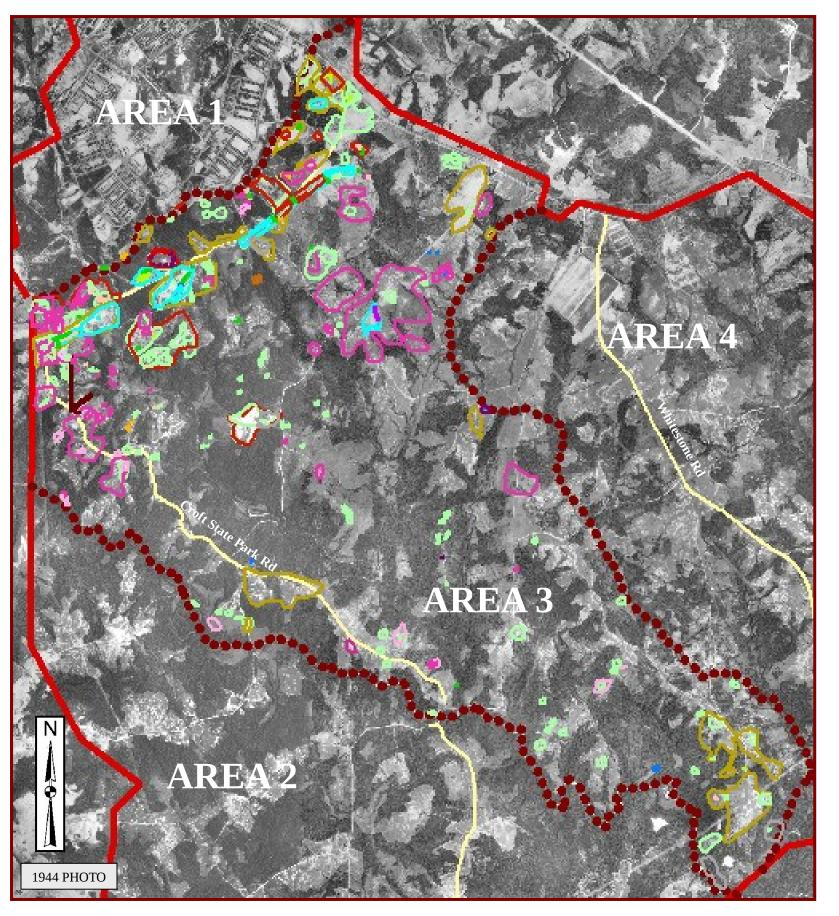
NOTE: For details on each feature polygon, refer to the data within the GIS data (ESRI Shape File Format) on the accompanying DVD. This will provide information on the feature type, a UTM coordinate and remarks as appropriate. Select features will be presented in this report.







AREA 3 – OVERVIEW OF ALL FEATURES



All of the features found during analysis of the five photo years are displayed on this 1944 photo.



FEATURES LEGEND

FE/	ATURES LEG
	. NIA NTC (800), 20
	5(8T T
	ser ow li'i'
	sis ii clam
	201198 - Circon
	ាន រាមសារ÷លង
	्र शास⇔ T tons ei≠⊙.
	≫courtra I ⊘ o
) (I : T
	ំពុំពេះខេត្ត
	sinn≞S ormits
	∋≋≊⊂ thundbe
	⇒fielæd Rfe L
	⇒€±512(2÷1531)
	⇒errund ∋est:
	m saist Cir m ea
	ndum te ditiwa
	Jbjest-
	distribute data
	upon Staceac
	Hime
	≥j≮
	s àiti gi c
	∛វ∳ែរ ដែល/e
	stru o tite e
	is bright
	i we
	attent påres
	0.15000
	i Aleit cosei in Neoko

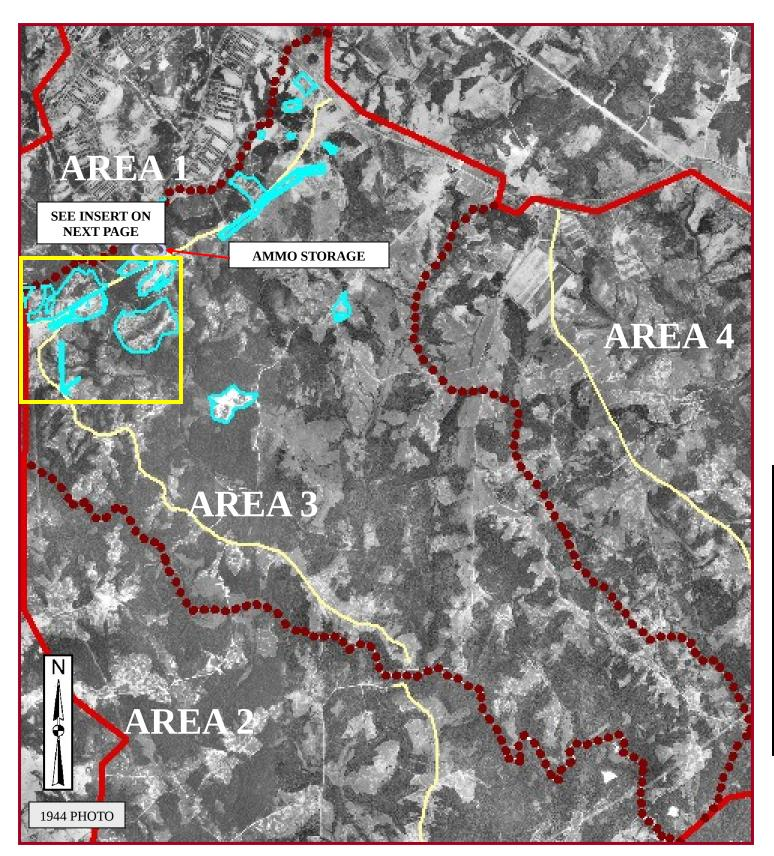


ця́ця uur i

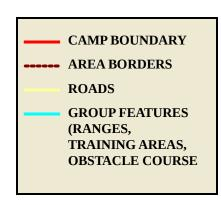
ecină e

NOTE: For details on each feature polygon, refer to the data within the GIS data (ESRI Shape File Format) on the accompanying DVD. This will provide information on the feature type, a UTM coordinate and remarks as appropriate. Select features will be presented in this report.

AREA 3 – FIELD TRAINING AREAS RANGES, TRAINING AREAS, OBSTACLE COURSES, AND TARGETS DISPLAYED AS A GROUP



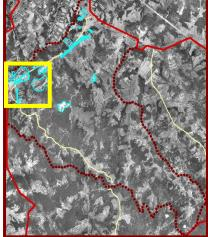




RANGES, TRAINING AREAS, OBSTACLE COURSES, AND TARGETS ARE CONSOLIDATED AND DISPLAYED AS ONE **GROUP CALLED "FIELD TRAINING** AREAS". THE LOCATION OF MANY OF THESE FEATURES IS SUPPORTED BY ANCILLARY DATA.

SEE THE FOLLOWING PAGE (S) FOR AN EXPLANATION OF THE INSERTS USED TO DISPLAY EXAMPLES OF THESE ANALYZED FEATURES.

AREA 3 – FIELD TRAINING AREAS, OBSTACLE COURSES, RANGES, TRAINING AREAS, OBSTACLE COURSES, AND TARGETSDISPLAYED AS A GROUP

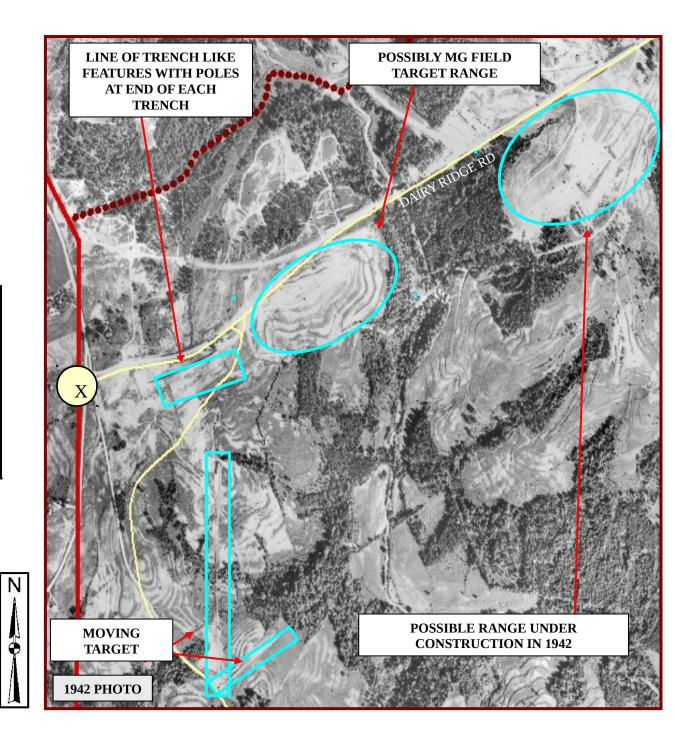


LOCATION MAP

INSERTS SHOW THE CHANGES SEEN IN FOUR SEPARATE YEARS OF AERIAL PHOTOS.

1942 PHOTOS INDICATE THAT NOT ALL OF THE RANGES NAMED ON THE 1942 "PLANS & TRAINING MAP SECTIONS" WERE INSTALLED IN SEPTEMBER OF THAT YEAR. THEY ARE FOUND ON THE 1944 PHOTOS.









FORMER CAMP CROFT ARMY TRAINING FACILITY, SPARTANBURG, S.C.



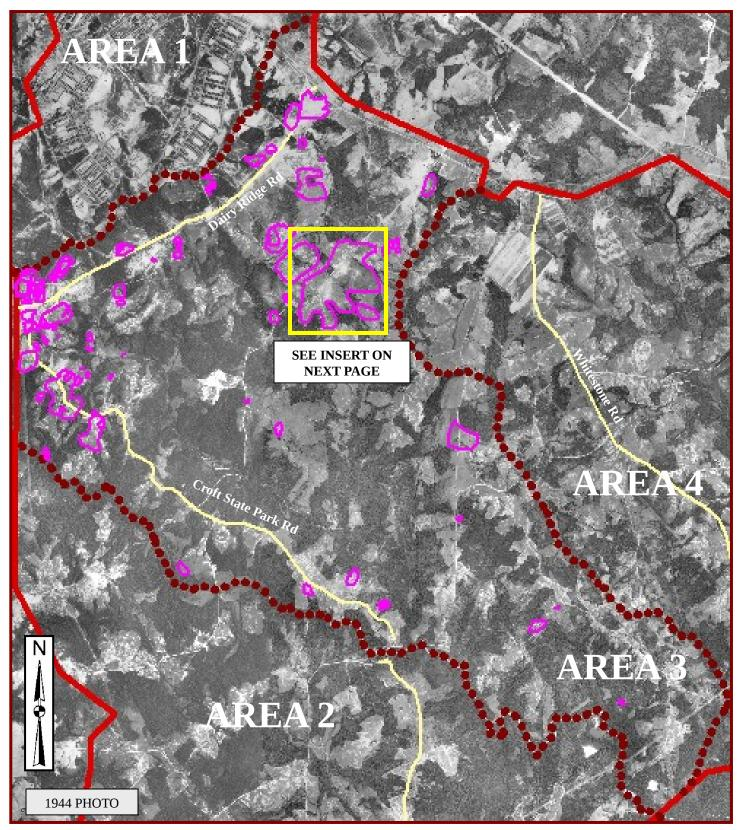
MOVING

TARGET

1944 PHOTO

1999 PHOTO

AREA 3 – CIRCULAR SHAPED FEATURES POSSIBLE IMPACT CRATERS, PITS, AND CIRCLE FEATURES DISPLAYED AS A GROUP





CAMP BOUNDARY

AREA BORDERS

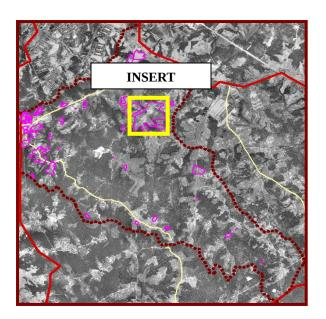
ROADS

GROUP FEATURES (PITS, IMPACT CRATERS, CIRCLE FEATURES)

POSSIBLE IMPACT CRATERS, PITS AND CIRCLE FEATURES HAVE BEEN CONSOLIDATED AND DISPLAYED AS ONE GROUP CALLED "CIRCULAR SHAPED FEATURES". THESE FEATURES EXHIBIT SIMILAR PHOTO SIGNATURES BUT THE ORIGIN OR CAUSE FOR THE SIGNATURE MAY VARY. IMPACTS OF EXPLOSIVES CAN RESULT IN SIGNATURES THAT ARE ANALYZED AS PITS OR CIRCLE FEATURES.

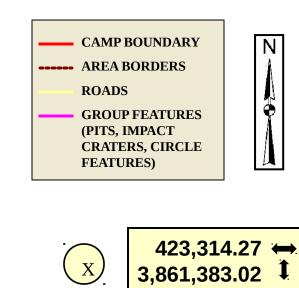
SEE THE FOLLOWING PAGE (S) FOR AN EXPLANATION OF THE INSERTS USED TO DISPLAY EXAMPLES OF THESE ANALYZED FEATURES.

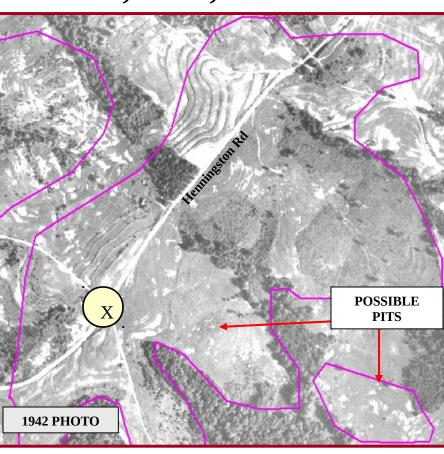
AREA 3 – CIRCULAR SHAPED FEATURES – SELECTED FEATURES POSSIBLE IMPACT CRATERS, PITS, AND CIRCLE FEATURES DISPLAYED AS A GROUP

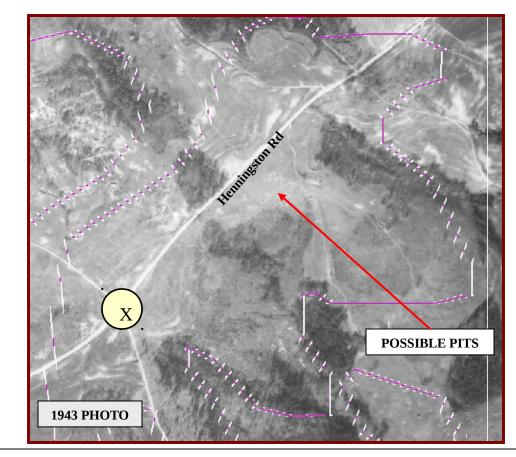


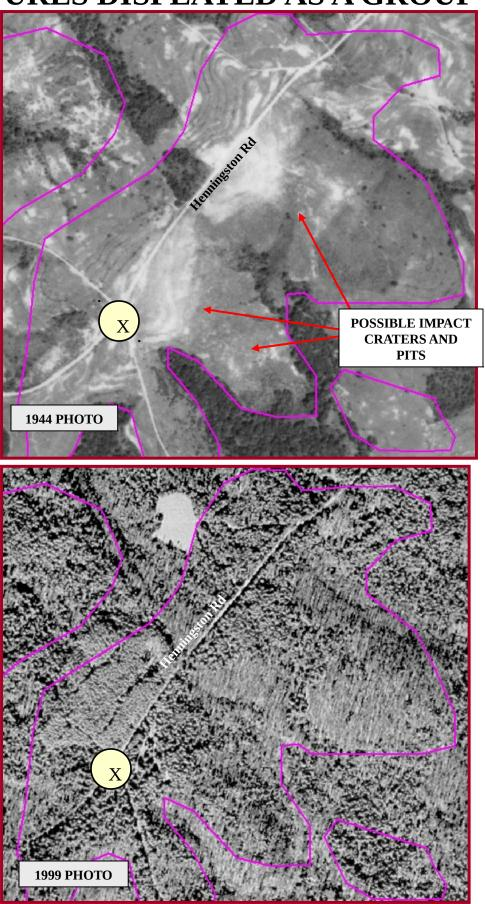
LOCATION MAP

ACTIVITY INCREASED FROM VERY LITTLE IN THE AREA IN 1942 TO LARGE AREAS OF DISTURBANCE (POSSIBLY IMPACT CRATERS AND PITS) IN 1944.

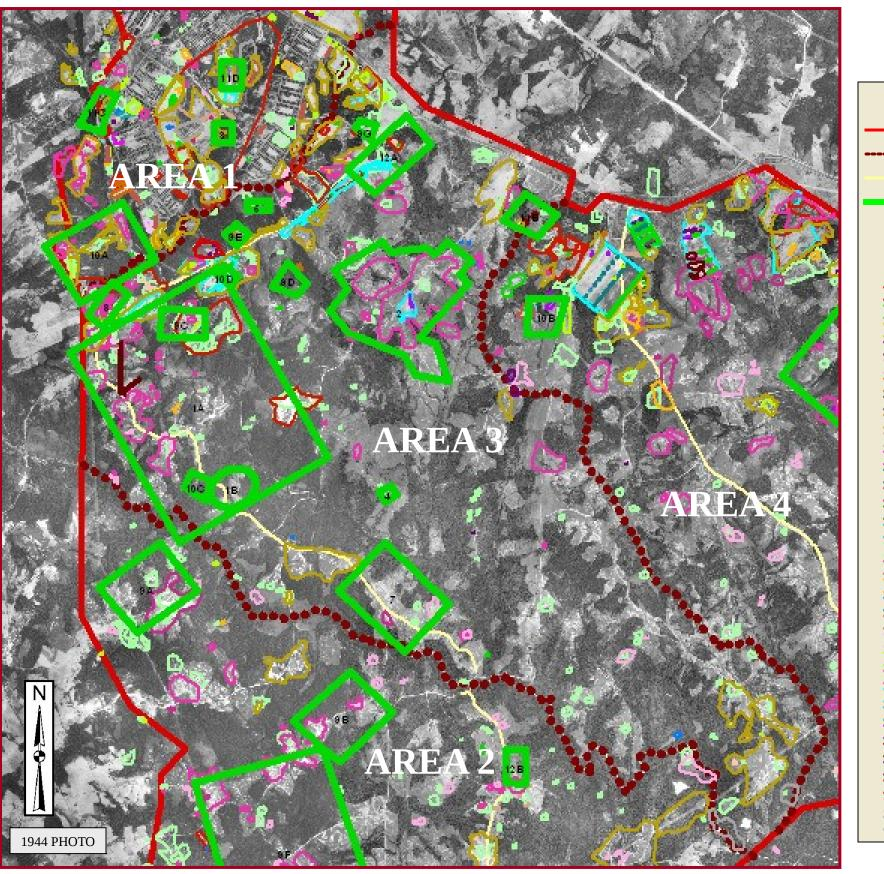








AREA 3 – ALL FEATURES FOUND DISPLAYED WITH OOUs





October 2005

LEGEND

- **CAMP BOUNDARY**
- **AREA BORDERS**
- ROADS
- ORDNANCE **OPERABLE UNIT** (OOU)

FEATURES LEGEND

	พ.ศ. ก.ศ. (18 ธอ./15 ธ
<u></u>	
1.13	\$18 T T
<u> </u>	sist own tit
=:	
	stis ill clatting
	នំដំបានសំខាន់ ខេត់ផលាក
	Jaamee teesa
===	
	३ शास ⇔ Т tons eise
	≯kottur±re h⊘in
T) Carini
==:	
=:	SC I \$≎≹ S
	si∩in∎is se≜⊫te -
	ses thindbe
=======================================	
<u> </u>	아프리호네 카르니
	⇒र ± का देख ⊭ी ऽ का ।
	∺ະແກ⊈∋ອ∉ິ
	m saist: C r mer
	plaint de ditivits
	Jbject
=:	*
<u> </u>	apenament an
	Jun Ditaceac
	Hirting
====	
<u> </u>	>i<
	s àm gi lo
Ξī.	t≴⊫ishage
===	
	រដ្ឋហាល ពាន ខ
	15001 5 (21)
—;	coluble -
====	
<u> </u>	a i i i i ta pArtizi
	0.3.500
TT	viait coste in Neuk

13.67 iun i

steprine e

NOTE: For details on each feature polygon, refer to the data within the GIS data (ESRI Shape File Format) on the accompanying DVD. This will provide information on the feature type, a UTM coordinate and remarks as appropriate. Select features will be presented in this report.

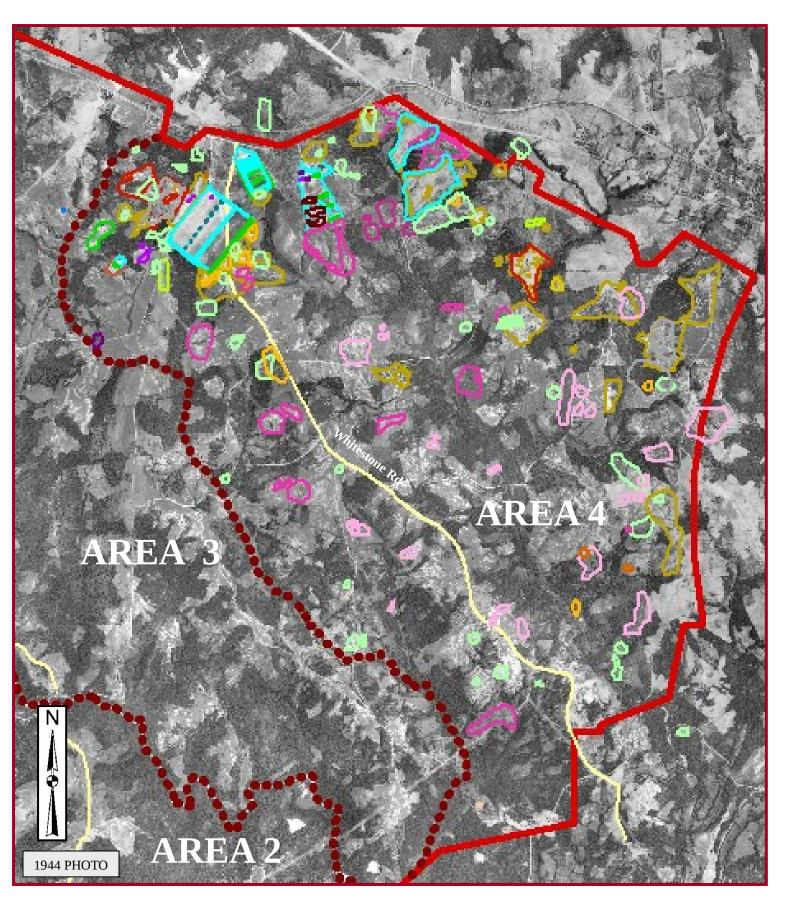




October 2005



AREA 4 – OVERVIEW OF ALL FEATURES

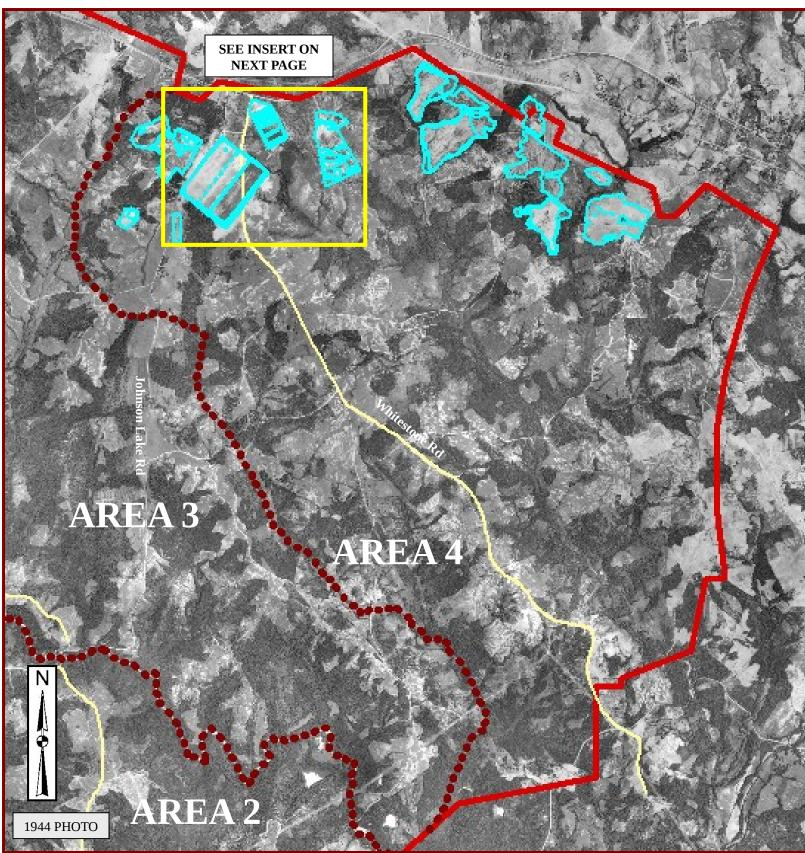


All of the features found during analysis of the five photo years are displayed on this 1944 photo. LEGEND **CAMP BOUNDARY AREA BORDERS** ROADS **NOTE**: For details on each FEATURES LEGEND feature polygon, refer to the data within the GIS data (ESRI Shape File Format) on the accompanying DVD. This will provide information on the feature type, a UTM coordinate and remarks as appropriate. Select features will be presented ιt in this report. ur n. é. e.

II	ณฑ ntr : 8 ออกว อะะ
	\$(\$T_T)
	sortowalti*
	sis ii dam is
	араны нарат н
	Jaanes 1400a
==	a arko Toménia w
===	
<u> </u>	exantre l⊖nau
) ≮±: †
	() ∩ ≉:≱ ()
	sinn⊉s termit
	ses) thaπbe :
	→《프리호네 3.F⊖ IC
	⇒K ≞si zis ÷ i si sini g
	waind sea
	m saist: O r it ereja
- T	plater de divisie:
	Jbject
==	Brewmeel Cales
	Juen Storage
	Hunr
===	514
=	S BITLO IS
	វង់គេ ដោយមេ
	aushi o mala 👘
	15 00 5 (2 1
	i ww.e
	a en en la companya de la companya d
	ានសារា
	ANT COSE IN MEDICE



AREA 4 – FIELD TRAINING AREAS RANGES, TRAINING AREAS, OBSTACLE COURSES, AND TARGETS DISPLAYED AS A GROUP





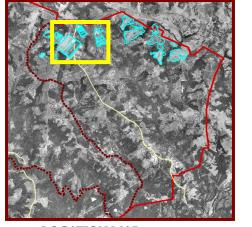
October 2005

RANGES, TRAINING AREAS, OBSTACLE COURSES, AND TARGETS ARE CONSOLIDATED AND DISPLAYED AS ONE GROUP CALLED "FIELD TRAINING AREAS". THE LOCATION OF MANY OF THESE FEATURES IS SUPPORTED BY ANCILLARY DATA.

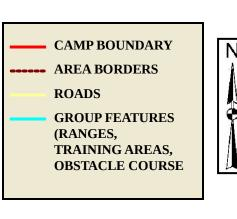
SEE THE FOLLOWING PAGE (S) FOR AN EXPLANATION OF THE INSERTS USED TO DISPLAY EXAMPLES OF THESE ANALYZED FEATURES.

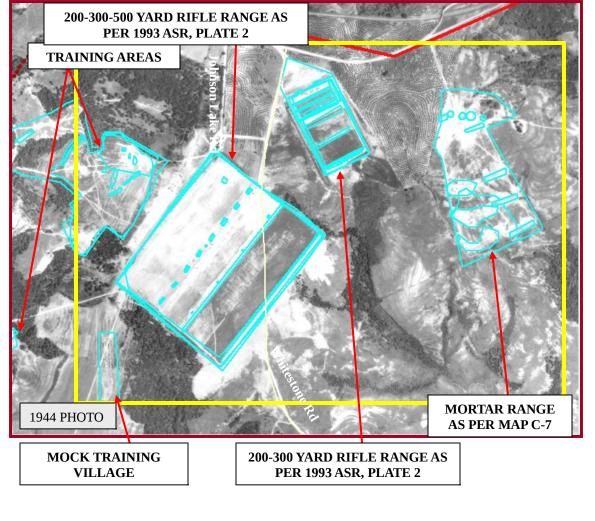
- CAMP BOUNDARY
- AREA BORDERS ROADS
- GROUP FEATURES (RANGES, TRAINING AREAS, OBSTACLE COURSE

AREA 4 – FIELD TRAINING AREAS – SELECTED FEATURES RANGES, TRAINING AREAS, OBSTACLE COURSES, AND TARGETS DISPLAYED AS A GROUP




LOCATION MAP









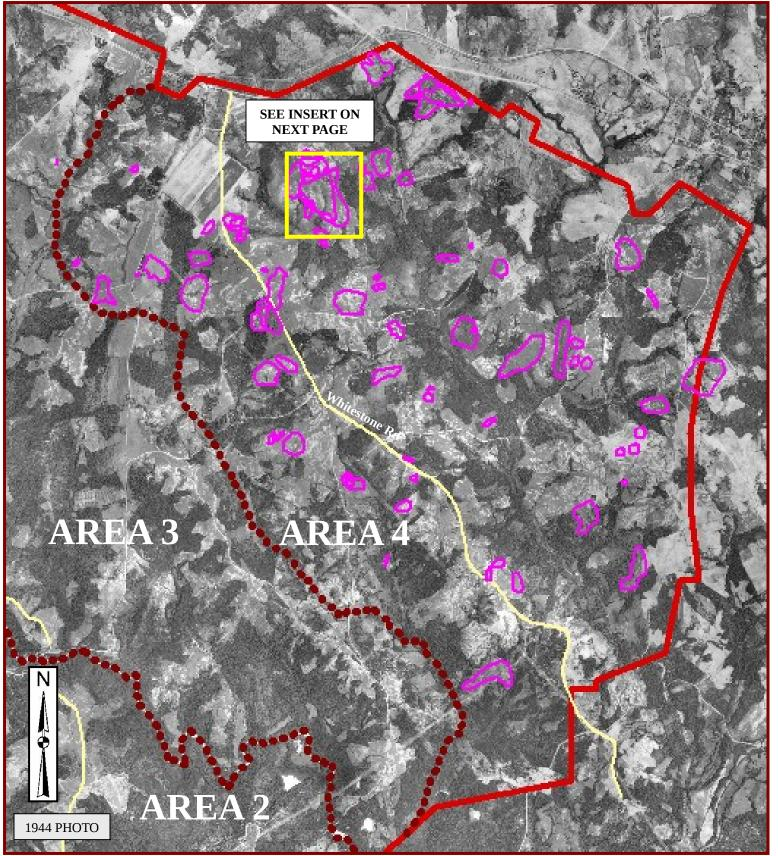




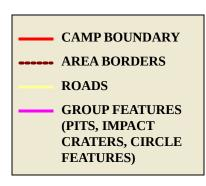
FORMER CAMP CROFT ARMY TRAINING FACILITY, SPARTANBURG, S.C.

1999 PHOTO

AREA 4 – CIRCULAR SHAPED FEATURES POSSIBLE IMPACT CRATERS, PITS, AND CIRCLE FEATURES DISPLAYED AS A GROUP



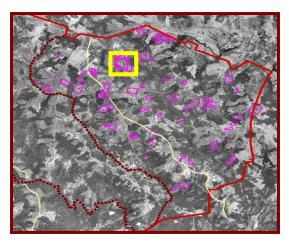




POSSIBLE IMPACT CRATERS, PITS AND CIRCLE FEATURES HAVE BEEN CONSOLIDATED AND DISPLAYED AS ONE GROUP CALLED "CIRCULAR SHAPED FEATURES". THESE FEATURES EXHIBIT SIMILAR PHOTO SIGNATURES BUT THE ORIGIN OR CAUSE FOR THE SIGNATURE MAY VARY. IMPACTS OF EXPLOSIVES CAN RESULT IN SIGNATURES THAT ARE ANALYZED AS PITS OR CIRCLE FEATURES.

SEE THE FOLLOWING PAGE (S) FOR AN EXPLANATION OF THE INSERTS USED TO DISPLAY EXAMPLES OF THESE ANALYZED FEATURES.

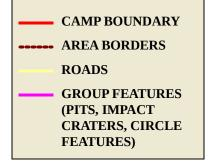
AREA 4 – CIRCULAR SHAPED FEATURES – SELECTED FEATURES POSSIBLE IMPACT CRATERS, PITS, AND CIRCLE FEATURES DISPLAYED AS A GROUP

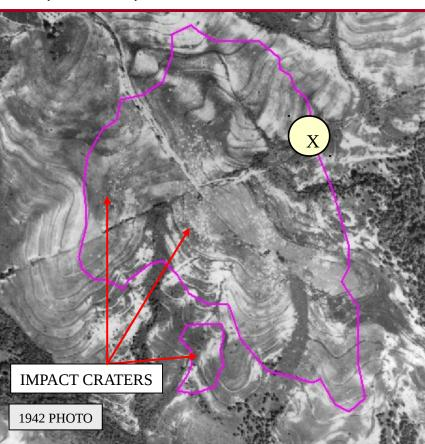


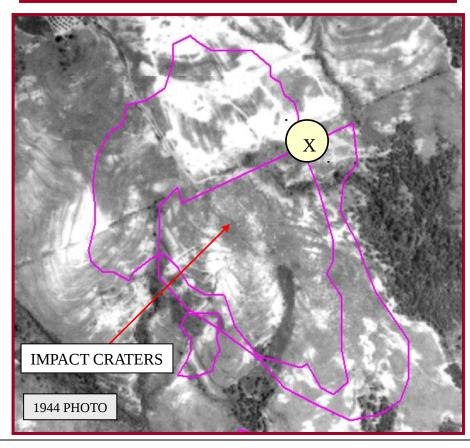
LOCATION MAP


IMPACT CRATERS ARE EVIDENT IN 1942 PHOTOS. THEY ARE LESS EVIDENT IN THE 1943 TO 1951 PHOTOS BECAUSE OF THE SMALLER SCALE OF THE PHOTOS. OTHER ACTIVITY IS EVIDENT IN THE 1943 TO 1951 PHOTOS. FOR INSTANCE A RANGE WAS BUILT AND DESTROYED IN THE NORTHEAST SECTION OF THIS FEATURE.

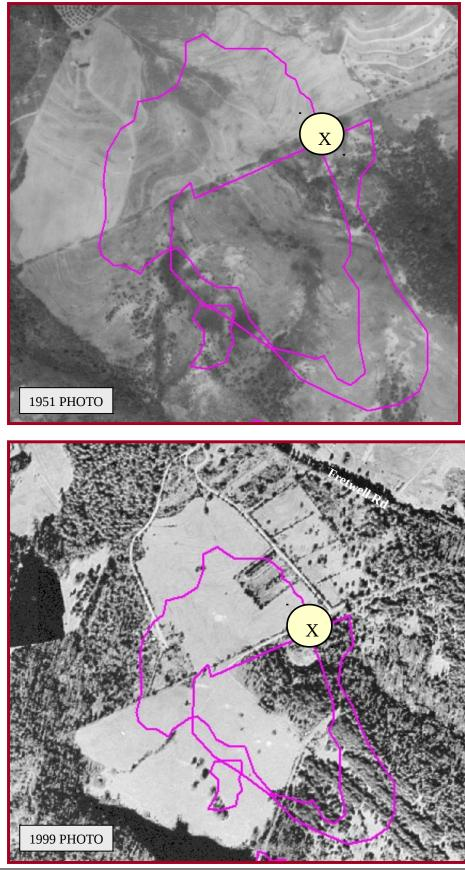








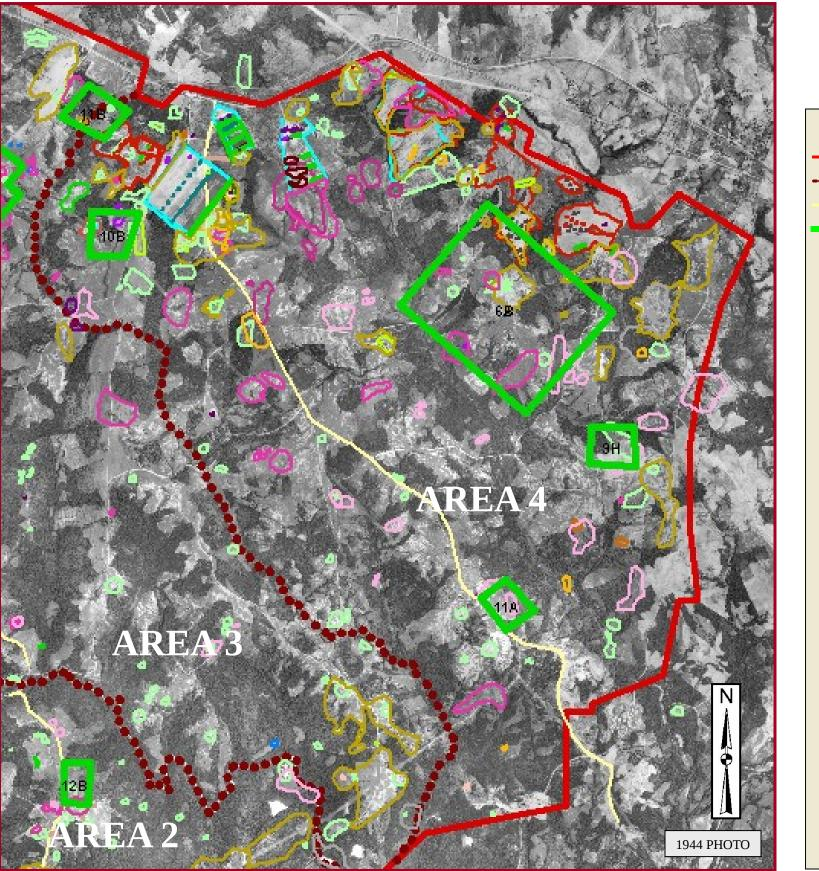






N

AREA 4 – ALL FEATURES FOUND DISPLAYED WITH OOUs





CAMP BOUNDARY AREA BORDERS

LEGEND

ROADS

(OOU)

518 T - T serowiti*

) CD 1

000

innes seints

ses thundbe

아이들에 손에 가지면 이

 $\rightarrow \epsilon \pm ii \pi d \rightarrow \sigma_{ee}$

Jurn States c

dbjest

Hime 2 [4]s àm g ∛ដែ∳ដែរ ដែល (ខ

stano as e

insei

i unu e

ានសហគ

ITERIT DATES

ARDER OF SUIT

ala amere b≢erea.

_ and sublicities

=:

===

===

_

===

ORDNANCE

OPERABLE UNIT

FEATURES LEGEND

มกกทาง (Status e+)

э ятко Тозз е́лей, шуско ⇒kturte konut t

⇒¢esizis÷is arig

im saist Cir freeçrij olutor de ditivitations e

dterminel claims)

I fixed cose in Neokas

NOTE: For details on each feature polygon, refer to the data within the GIS data (ESRI Shape File Format) on the accompanying DVD. This will provide information on the feature type, a UTM coordinate and remarks as appropriate. Select features will be presented in this report.

Page 49

GLOSSARY

Ammo Storage – Place ammunition is stored, usually indicated by a "U" or "C" shaped berms in close proximity to igloos or bunkers.	Impact Crater(s) – Area of ordnance impacts (resulting
Berm – Man-made ridge or embankment, constructed of natural or man-made materials often used to prevent the movement of materials.	Mounded Material – Substance which has been placed i
Borrow Pit – A relatively deep, steep-sided hole in the ground surface. Materials extracted are usually utilized at another site during construction projects.	Object – An item, probably man-made, seen in analysis
Building – Relatively permanent, usually box-like and roofed structure. A product of construction.	Obstacle Course – A military training course filled with must be negotiated.
Circle Feature – A circular shaped ground scar, varying in size and shape that does not appear to be natural. No depth is apparent for these features, however they may be associated with impact areas or training areas.	Open Storage – An open-air, outdoor area for storage of
Cleared Area – Area from which man has removed trees, shrubs, or other natural vegetation cover.	Other – Descriptions are noted in the remarks section of
Dark-Toned Area – A general, somewhat subjective, classification of the wide range of tones/shades visible on panchromatic photography.	Pit – A relatively deep, steep sided hole in the ground sur
Disturbed Ground – Rough ground surface that has been cleared, overturned, dug up, filled and/or changed from the surrounding area. This differs from a ground scar, which generally have a more uniformed appearance.	Range – An area of military training. May be associated
Ditch – A long, narrow trench or furrow dug in the ground, as for drainage or irrigation.	Rifle Range – Self-explanatory. Named via ancillary dat
Fence – A structure serving as an enclosure, a barrier, or a boundary, usually made of posts or stakes joined together by boards, wire, or rails.	Structure – Buildings or other man-made geometric feat
Firing Point – Place soldiers sit/stand to fire weapons.	Target – Feature of area for weapons training accuracy.
Gas Chamber – In this report the feature looks like a building or tent area. It was named because there is supporting ancillary data.	Tower – Elevated structure, such as a water tank, guard to
Graded Area – Area where the ground surface has been shaped, usually leveled to a smooth horizontal or sloping surface.	Training Area – Area of military training. Various feature features (walls, fences, etc.), buildings/structures, vehicle
Grenade Range – Self-explanatory. Named via ancillary data.	Trench – A long, narrow excavation, having steep-sided
Ground Scar – Ground surface, vegetated or not, where marks from a previous activity or feature or from a subterranean feature are visible. Ground scars can result from many things, therefore vary greatly in appearance (e.g. septic drain fields, archaeological features, buried waste disposal pits, filled trenches, etc.)	Vehicle Tracks – Self-explanatory. A cluster of vehicle t



ng from ground or aerial weapons delivery).

ed in piles in the vicinity of a site.

is but not distinctive enough to identify.

ith obstacles (hurdles, fences, walls, and ditches) that

of materials, supplies, or equipment.

of the GIS file.

surface.

ed with weapons training.

data.

eatures, which project above ground surface.


tower, or observation tower.

tures are associated with these areas – such as obstacle cle tracks, etc.

ed walls.

e tracks may indicate training in the area.

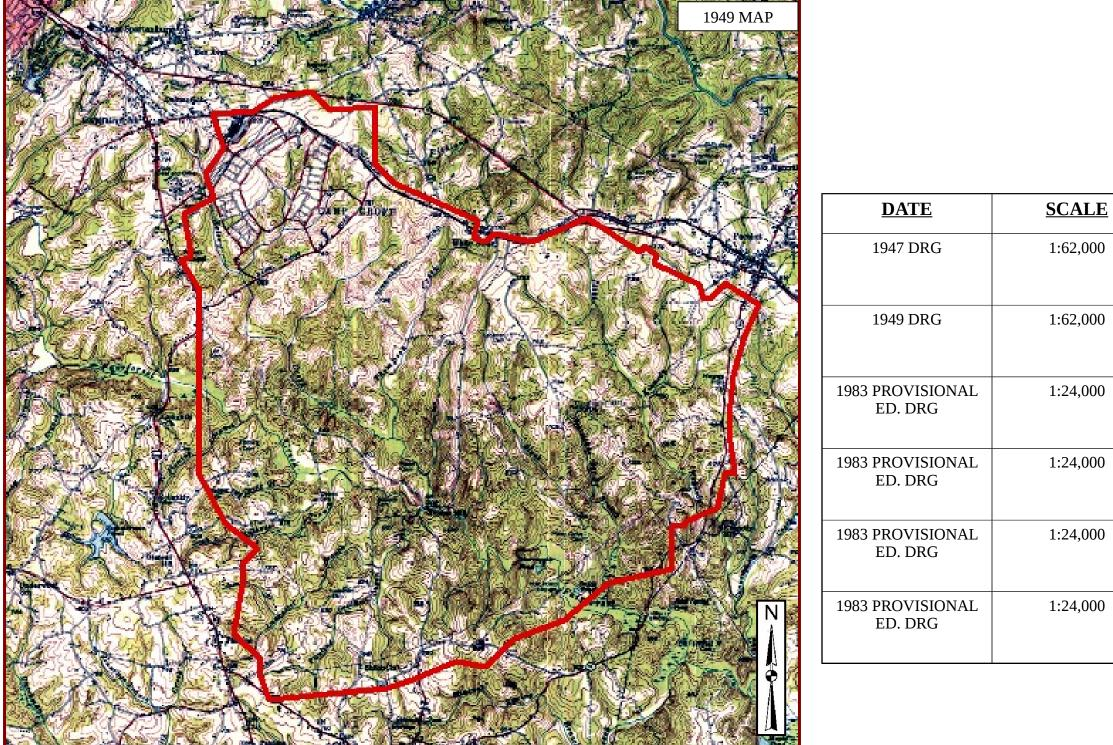
PHOTOGRAPHIC SOURCES



DATE	<u>SCALE</u>	SOURCE	<u>SPOT</u> <u>#/SYMBOL</u>	<u>CAN #</u>
22 SEPTEMBER 1942	1:11,000	NARA II, RG 373	2A-61	ON # 008704
22 SEPTEMBER 1942	OBLIQUE	NARA II, RG 373	2A-61	ON # 008704
16 DECEMBER 1943	1:20,000	NARA II, RG 373	3A-563	ON # 009120
16 JUNE 1944	1:20,000	NARA II, RG 145	N/A	NARA CAN # 4588
25 JANUARY 1945	1:24,000	NARA II, RG 373	C-6969	ON # 003520
24 MAY 1951	1:20,000	NARA II, RG 145	ATB	ON # 039835
16 DECEMBER 1951	1:20,000	NARA II, RG 145	ATB	ON # 039637
DOQ 1999	IMETER	SC DEPARTMENT OF NATURAL RESOURCES		



MAP SOURCES





1	SOURCE	<u>NAME</u>
	U.S.G.S.	SPARTANBURG, SC
	U.S.G.S.	SPARTANBURG, SC
	U.S.G.S.	SPARTANBURG, SC
	U.S.G.S.	PACOLET, DC
	U.S.G.S.	GLENN SPRINGS, SC
	U.S.G.S.	MOORE, SC

REFERENCES



Photo Sources: www.schistory.net/campcroft

- Archives Search Report, September 1993, Findings for the former Camp Croft Army Training Facility, Spartanburg, South Carolina; Project Number IO4SC001603.
- Crawley, Ron. "Camp Croft Homepage, US Army Infantry Replacement Training Center." 2001-2005. (Publisher?). 11 Oct. 2005. < http://www.schistory.net/campcroft/index.html >.
- Former Camp Croft Final Supplemental Archive Search Report, Volume I; March 1996; Prepared by: Environmental Science & Engineering, Inc., Gainesville, FL, ESE Project No. 3195165G-0200-3100
- Turpin, Susan, Carolyn Creal, Ron Crawley and James Crocker. <u>When the Soldiers Came to Town.</u> Spartanburg: Hub City, 2004.
- U.S. Army Signal Corps, 1943, <u>A Camera Trip Through Camp Croft, Spartanburg, S.C</u>., Brooklyn and New York: Ullman Company.
- WWII Camp Croft Photographs of Joseph Peter Pizzimenti, Spartanburg County Public Libraries, 151 S. Church Street, Spartanburg, SC 29306.

