# **ASR SUPPLEMENT**

#### **INSTALLATION NAME: CP CROFT**

**FFID:** SC9799F4926

#### FUDS PROPERTY NUMBER: I04SC0016

#### **TOTAL PROPERTY ACREAGE:** 19044

**MSC:** South Atlantic Division - 41506 SPARTANBURG, SC 29302

#### **POC for this data:**

Robert Hoffman, Rock Island District Phone: 309-794-5504 Email: robert.e.hoffman@mvr02.usace.army.mil

#### DOES THE INSTALLATION HAVE ANY A/I RANGES? NO

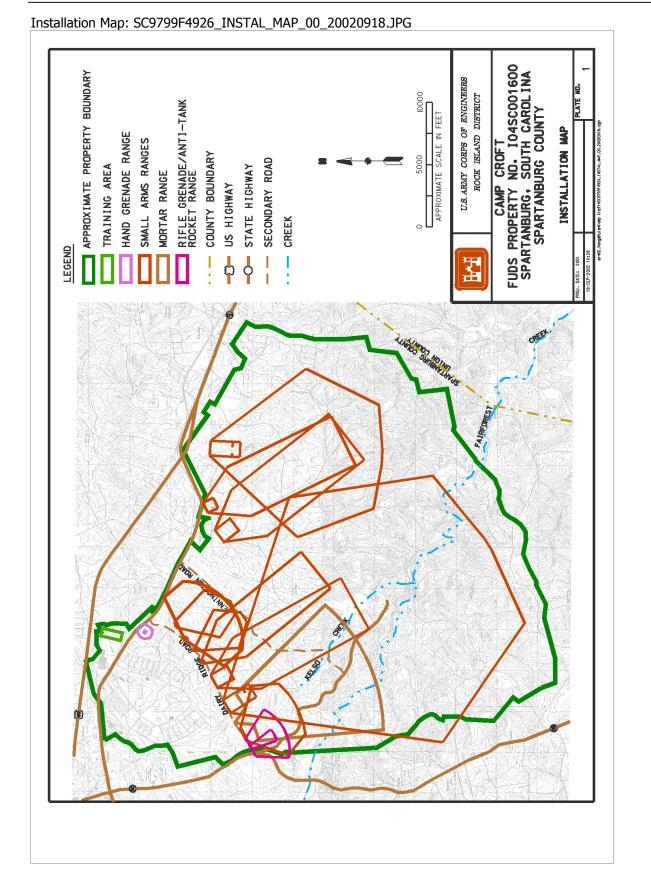
#### DOES THE INSTALLATION HAVE ANY CTT RANGES? YES

#### TYPES OF MUNITIONS USED ON THIS INSTALLATION: Conventional

#### **INFORMATION IN THIS SUPPLEMENT WAS GATHERED FROM THE:** ASR

MMR AREA SUMMARY							
	PROJECT PLATE AARS RMIS No. No. RANGE NAME SUB-RANGE NAME ACREAGE AOC RANGE ID						
No.	No.	_	SUB-KANGE NAME	ACREAGE	AUC	RANGE ID	
		Gas					
03	R01	Chambers		24		I04SC001603R01	
		Grenade					
03	R02	Court		25		I04SC001603R02	
		Range					
03	R03	Complex 1		12288		I04SC001603R03	
	R03-					I04SC001603R03-	
03	SR01		KD 300 Rifle Range	1112		SR01	
	R03-					I04SC001603R03-	
03	SR02		KD 500 Rifle Range	1259		SR02	
	R03-					I04SC001603R03-	
03	SR03		Landscape Range	260		SR03	
	R03-					I04SC001603R03-	
03	SR04		AA Miniature Range	599		SR04	

	R03-			I04SC001603R03-
03	SR05	Pistol Range	224	SR05
	R03-			I04SC001603R03-
03	SR06	1000" MG Range	891	SR06
	R03-			I04SC001603R03-
03	SR07	Rifle Range	1259	SR07
	R03-	Machine Gun		I04SC001603R03-
03	SR08	Range	8355	SR08
	R03-	60mm/81mm		I04SC001603R03-
03	SR09	Mortar Range	1866	SR09
	R03-			I04SC001603R03-
03	SR10	1000" AT Range	482	SR10
	R03-	Moving Target AT		I04SC001603R03-
03	SR11	Range	209	SR11
	R03-			I04SC001603R03-
03	SR12	Combat Range	2797	SR12



Date Printed: 11/26/2004

# INSTALLATION NAME

CP CROFT SPARTANBURG, SC

# **FUDS PROJECT**

I04SC001603 -

**PROJECT COMMENTS:** CESAC comments: Project consists of at least 12 impact areas. Site is being systematically studied through two EE/CAs with data from two Archive Search Reports.

CEMVR comments: On November 4, 1940, the War Department announced that a new training center would be located in Spartanburg County, South Carolina. Camp Croft Infantry Replacement Training Center (IRTC) was officially activated on January 10, 1941, with housing for 20,000 trainees and support personnel. It served the next fourplus years as one of the Army's principal IRTCs and approximately one-quarter of a million soldiers were trained. Camp Croft was also a prisoner of war camp. The installation was declared surplus to the Army's needs in November, 1946, and excessed to the War Assets Administration in 1947.

MMR AREA NAME: Gas Chambers					
RMIS Range ID: I04SC001603R01					
HISTORIC USE: HISTORIC USE TRAINING AREA/MANEUVER AREA	<b>Start Year</b> 1941		<b>Comments</b> N/A		
CURRENT USE:CURRENT USESTART YResidential - Single Family1947	<b>'ear Comme</b> N/A	NTS			
ACREAGE: Land: Tidal Water: Inland Water: Total: Tidal Water with Public Exposur	re Pathway:	24 0 0 24 No			
MMR ACREAGE:Identified:0Suspected:24Not Suspected:0					
RISK ASSESSMENT CODE:Hazard Severity:IIIHazard Probability:BRAC Score:3					
CLASSIFICATION(S): Training					
RANGE / NON-RANGE: Range					
LAND USE RESTRICTIONS: Unrestricted Public Access					
	MDD) 10410	110			

# CONSTRUCTION DATE: (YYYYMMDD) 19410110

# **THE FOLLOWING TYPES OF MUNITIONS WERE USED ON THIS RANGE:** Conventional

**DESCRIPTION:** The gas chambers were located just northeast of the former cantonment area. The range fan lies entirely within site boundaries and does not overlap any other range fans.

**COMMENTS:** Historic maps indicate there were 3 gas chambers in this area during the WWII era known as Range 14. It is assumed CS was used in the chambers. The range fan is the immediate area surrounding the buildings. The fan does not go beyond site boundaries or overlap other range fans. A residential area is nearby. However, it is unlikely that residual CS is present after 50 years since site closure. The range received a RAC score of 3 due to the potential for riot control agents to exist there. Since this is unlikely, RAC 5 should be considered.

# HAVE THERE BEEN ANY DOCUMENTED INCIDENTS ON THIS RANGE? No Answer

#### **RANGE MUNITIONS:**

MUNITIONS ID	MUNITIONS	Used Start Date	Used End Date
RIOT CONTROL	Grenade, CN-1, ABC-	194101	194704
AGENTS(CTT36)	M25A1		

#### **RANGE LAND ACCESS AND RESTRICTIONS:**

<b>RESTRICTION TYPE</b>	RESTRICTION	DESCRIPTION
Α	NO CONTROLS	No known access controls
L	OTHER (Must Describe)	No known Land Use Restrictions

#### **RANGE OWNERS:**

Owner Type	<b>OWNER DESCRIPTION</b>	LEASE	Lease Termination	REVOCATION OF
0	unknown private owners		NO	NO

#### **RANGE DEMOGRAPHICS:**

Түре	ΝΑΜΕ	STATE	COUNTRY
CO	Spartanburg	SC	UNITED STATES
CT	Spartanburg	SC	UNITED STATES

#### **SOIL TYPE:** SAND-SILT/SAND-CLAY

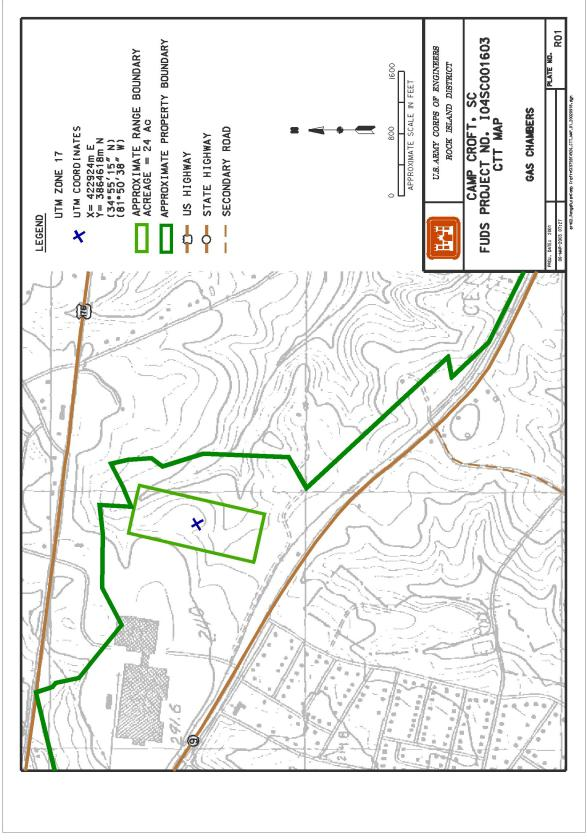
#### TOPOGRAPHY: FLAT

#### **VEGETATION:** LOW GRASS AND FEW SHRUBS

Avg Depth (in feet)25Drinking Water SupplyUNKNOWNRange Contamination from residue of munitionsUNKNOWN

DATUM:	NAD83
UTM X: (meters)	422924.00
UTM Y: (meters)	3864618.00
UTM ZONE:	17
Latitude:	34° 55' 15" N
Longitude:	81° 50' 37" W





MMR AREA NAME: Grenade Court				
RMIS Range ID: I04SC001603R02				
HISTORIC USE:Start YearEnd YearCommentsHAND GRENADE19411947N/A				
CURRENT USE:START YEARCOMMENTSCURRENT USE1947N/A				
ACREAGE:       25         Land:       25         Tidal Water:       0         Inland Water:       0         Total:       25         Tidal Water with Public Exposure Pathway:       No				
MMR ACREAGE:Identified:0Suspected:25Not Suspected:0				
RISK ASSESSMENT CODE:Hazard Severity:IIHazard Probability:BRAC Score:2				
CLASSIFICATION(S): Training				
RANGE / NON-RANGE: Range				
LAND USE RESTRICTIONS: Unrestricted Public Access				

# CONSTRUCTION DATE: (YYYYMMDD) 19410110

## **THE FOLLOWING TYPES OF MUNITIONS WERE USED ON THIS RANGE:** Conventional

**DESCRIPTION:** The Grenade Court was located just east of the cantonment area and south of the gas chambers. The range fan lies within site boundaries and does not overlap with other range fans.

**COMMENTS:** This range is the location of a former WWII era grenade court, also known as Range 12. It is assumed that this range was a live grenade court and utlized Mk II fragmentation grenades. The range fan used is the standard range fan for a live grenade court as given in AR 750-10, January 1944. The range fan does not extend beyond site boundaries or overlap other range fans. The range received a RAC score of 2 due to the potential for hand grenades to exist there.

# HAVE THERE BEEN ANY DOCUMENTED INCIDENTS ON THIS RANGE? No Answer

RANGE MUNITIONS: MUNITIONS ID	MUNITIONS	Used Start Date	Used End Date
HAND GRENADES, LIVE(CTT03)	Mk II, Hand Grenade, Frag	194101	194704
HAND GRENADES, PRACTICE(CTT06)	M21, Practice Hand Grenade	194101	194704

#### **RANGE LAND ACCESS AND RESTRICTIONS:**

<b>RESTRICTION TYPE</b>	RESTRICTION	DESCRIPTION
Α	NO CONTROLS	No known access controls
L	OTHER (Must Describe)	No known Land Use Restrictions

#### **RANGE OWNERS:**

ANOF MUNITTONS.

Owner Type	<b>OWNER DESCRIPTION</b>	LEASE	Lease Termination	REVOCATION OF
0	unknown private		NO	NO
	owners			

#### **RANGE DEMOGRAPHICS:**

ΤΥΡΕ	ΝΑΜΕ	STATE	COUNTRY
CO	Spartanburg	SC	UNITED STATES
CT	Spartanburg	SC	UNITED STATES

#### **SOIL TYPE:** SAND-SILT/SAND-CLAY

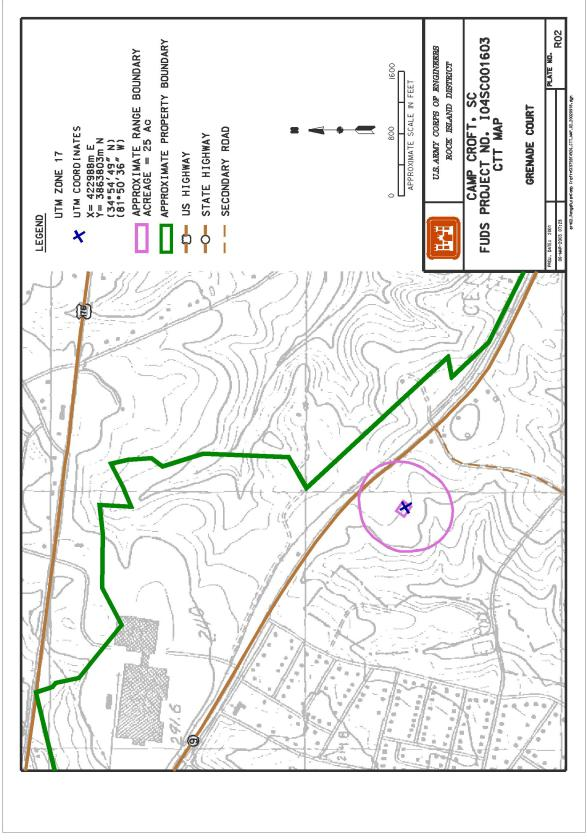
#### TOPOGRAPHY: FLAT

#### **VEGETATION:** LOW GRASS AND FEW SHRUBS

Avg Depth (in feet)25Drinking Water SupplyUNKNOWNRange Contamination from residue of munitionsUNKNOWN

DATUM:	NAD83
UTM X: (meters)	422988.00
UTM Y: (meters)	3863803.00
UTM ZONE:	17
Latitude:	34° 54′ 49″ N
Longitude:	81° 50' 35" W





## **MMR AREA NAME:** Range Complex 1

# **RMIS Range ID:** I04SC001603R03

HISTORIC USE: HISTORIC USE MORTAR RIFLE GRENADE, ANTI-TAN SMALL ARMS	NK ROCKET	<b>Start Year</b> 1941 1941 1941	<b>End Year</b> 1947 1947 1947	<b>Comments</b> N/A N/A N/A
<b>CURRENT USE:</b> <b>CURRENT USE</b> Recreational Residential - Single Family	<b>Start Yea</b> 1947 1947	<b>r Comments</b> N/A N/A	5	
ACREAGE: Land: Tidal Water: Inland Water: Total: Tidal Water with Public	Exposure I	1	2288 0 0 2288 No	
MMR ACREAGE:Identified:0Suspected:12288Not Suspected:0				
RISK ASSESSMENT CODHazard Severity:IIHazard Probability:BRAC Score:2				
CLASSIFICATION(S): Training Small Arms Range				
RANGE / NON-RANGE:	Range			

#### LAND USE RESTRICTIONS: Unrestricted Public Access

#### CONSTRUCTION DATE: (YYYYMMDD) 19410110

#### **THE FOLLOWING TYPES OF MUNITIONS WERE USED ON THIS RANGE:** Conventional

**DESCRIPTION:** Range Complex 1 existed south of the former cantonment area near the center of the site. The range fans are mostly within site boundaries and fans of subranges overlap eachother.

**COMMENTS:** Range Complex 1 contained WWII era ranges 1-11 and 15. Included in these were a mortar range, an anti-tank range and several small arms ranges. A large portion of the complex is now a state park while the remainder is privately owned. Standard range fans were used for the individual types of subranges.

# HAVE THERE BEEN ANY DOCUMENTED INCIDENTS ON THIS RANGE? No Answer

RANGE MUNITIONS:			
MUNITIONS ID	MUNITIONS	Used Start Date	Used End Date
SMALL ARMS(CTT01)	50 Cal. Machine Gun		
SMALL ARMS(CTT01)	Small Arms, General	194101	194704
GROUND ROCKETS, LIVE(CTT11)	M6A1, Rocket, HEAT, 2.36-inch	194101	194704
GROUND ROCKETS, LIVE(CTT11)	M6A3, Rocket, HEAT, 2.36-inch	194101	194704
RIFLE GRENADES, LIVE(CTT12)	M9A1, Rifle Grenade, Anti-Tank	194101	194704
GROUND ROCKETS, RIFLE GRENADES, PRACTICE(CTT15)	M11A2, Practice Rifle Grenade	194101	194704
GROUND ROCKETS, RIFLE	M7A1, Practice	194101	194704
GRENADES, PRACTICE(CTT15)	Rocket, 2.36-inch		
GROUND ROCKETS, RIFLE	M7A3, Practice	194101	194704
GRENADES, PRACTICE(CTT15)	Rocket, 2.36-inch		
MORTARS, HE(CTT22)	60mm, HE, M49	194101	194704
MORTARS, HE(CTT22)	81mm, HE, M43	194101	194704
MORTARS, HE(CTT22)	81mm, HE, M56	194101	194704
MORTARS, (INCENDIARY,	60mm, Illum, M83	194101	194704
ILLUMINATION, SMOKE)(CTT23)			
MORTARS, (INCENDIARY,	81mm, Illum,	194101	194704
ILLUMINATION, SMOKE)(CTT23)	M301A2		
MORTARS, (WP)(CTT24)	60mm, Smoke, WP, 302	194101	194704
MORTARS, (WP)(CTT24)	81mm, Smoke, WP, M57	194101	194704

DANCE MUNITIONS

MORTARS, PRACTICE(CTT25)	60mm, Practice, M50A2	194101	194704
<b>RANGE LAND ACCESS AND RESTR</b> RESTRICTION TYPE RESTRICTION	RICTIONS: Description		

RESTRICTION TIPE	RESTRICTION	DESCRIPTION
Α	NO CONTROLS	No known access controls
L	OTHER (Must Describe)	No known Land Use Restrictions

#### **RANGE OWNERS:**

Owner Type	<b>OWNER DESCRIPTION</b>	LEASE	Lease Termination	REVOCATION OF
0	numerous private owners		NO	NO
S	Croft State Park		NO	NO

#### **RANGE DEMOGRAPHICS:**

ΤΥΡΕ	ΝΑΜΕ	STATE	COUNTRY
CO	Spartanburg	SC	UNITED STATES
СТ	Spartanburg	SC	UNITED STATES

#### **SOIL TYPE:** SAND-SILT/SAND-CLAY

# **TOPOGRAPHY:** GENTLY ROLLING

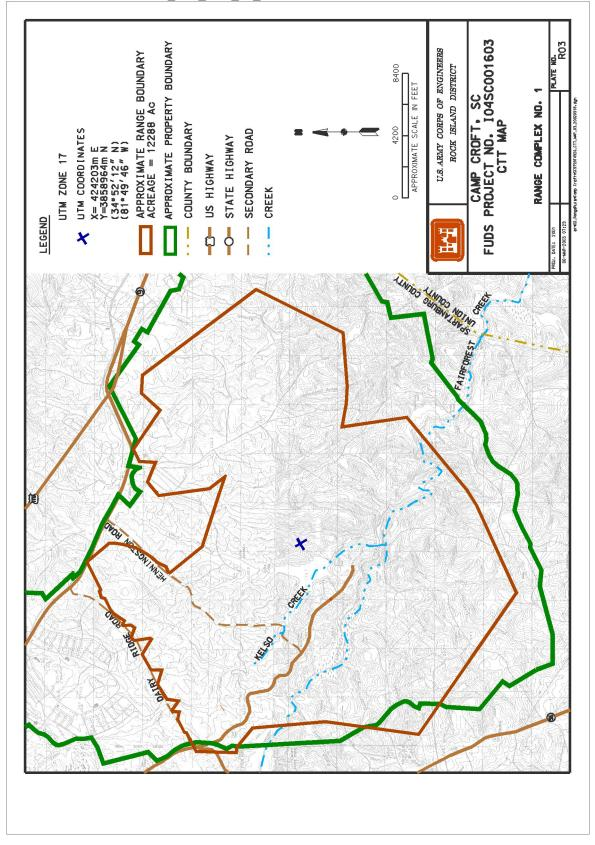
## **VEGETATION:** FOREST

#### GROUNDWATER

AVG DEPTH (IN FEET)	25
DRINKING WATER SUPPLY	Unknown
<b>RANGE CONTAMINATION FROM RESIDUE OF MUNITIONS</b>	Unknown

DATUM:	NAD83
UTM X: (meters)	424203.00
UTM Y: (meters)	3858964.00
UTM ZONE:	17
Latitude:	34° 52' 12" N
Longitude:	81° 49' 45" W

RANGE MAP: SC9799F4926\_CTT\_MAP\_03\_20020918.JPG



**SUB-RANGE NAME:** KD 300 Rifle Range **Complex Name:** Range Complex 1 **RMIS Range ID:** I04SC001603R03-SR01 **HISTORIC USE:** HISTORIC USE START YEAR END YEAR COMMENTS SMALL ARMS 1941 1947 N/A **CURRENT USE:** CURRENT USE START YEAR COMMENTS Residential - Single Family 1947 N/A Recreational 1947 N/A ACREAGE: Land: 1112 Tidal Water: 0 Inland Water: 0 Total: 1112 **Tidal Water with Public Exposure Pathway:** No **MMR ACREAGE:** Identified: 0 Suspected: 1112 Not Suspected: 0 **RISK ASSESSMENT CODE:** Hazard Severity: V Hazard Probability: B **RAC Score:** 5 (RAC OVERRIDE: Small Arms Only Range) CLASSIFICATION(S): Training **Small Arms Range** RANGE / NON-RANGE: Range

# LAND USE RESTRICTIONS: Unrestricted Public Access

# CONSTRUCTION DATE: (YYYYMMDD) 19410110

#### **THE FOLLOWING TYPES OF MUNITIONS WERE USED ON THIS RANGE:** Conventional

**DESCRIPTION:** KD 300 Rifle Range, formerly Range 1, is located in the east central area of Camp Croft. The range fan stays within site boundaries and overlaps other range fans.

**COMMENTS:** KD 300 Rifle Range is the former Range 1 on Camp Croft, a 300 yd known distance rifle range. Ordnance use on the range is limited to small arms ammunition. The range fan used is that of a standard 300 yd known distance rifle range as given by AR 750-10, January 1944. The range fan overlaps other range fans but does not extend beyond site boundaries. RAC 5 and NDAI is indicated due to the exclusive use of small arms ammunition.

# HAVE THERE BEEN ANY DOCUMENTED INCIDENTS ON THIS RANGE? No Answer

Answer

#### **RANGE MUNITIONS:**

<b>MUNITIONS ID</b>	MUNITIONS	USED START DATE	USED END DATE
SMALL ARMS(CTT01)	Small Arms, General	194101	194704

#### **RANGE LAND ACCESS AND RESTRICTIONS:**

<b>RESTRICTION TYPE</b>	RESTRICTION	DESCRIPTION
А	NO CONTROLS	No known access controls
L	OTHER (Must Describe)	No known Land Use Restrictions

#### **RANGE OWNERS:**

OWNER	<b>OWNER DESCRIPTION</b>	LEASE	LEASE	<b>REVOCATION OF</b>
ΤΥΡΕ			TERMINATION	LAND
S	Croft State Park		NO	NO
0	numerous private		NO	NO
	owners			

#### **RANGE DEMOGRAPHICS:**

ΤΥΡΕ	ΝΑΜΕ	STATE	COUNTRY
CO	Spartanburg	SC	UNITED STATES
CT	Spartanburg	SC	UNITED STATES

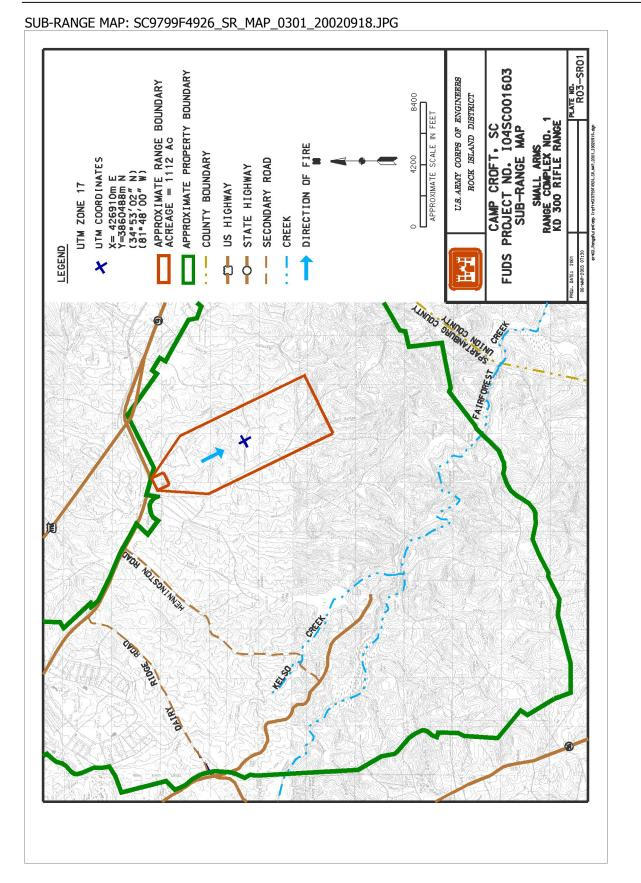
#### **SOIL TYPE:** SAND-SILT/SAND-CLAY

#### **TOPOGRAPHY:** GENTLY ROLLING

#### **VEGETATION:** FOREST

Avg Depth (in feet)25Drinking Water SupplyUNKNOWNRange Contamination from residue of munitionsUNKNOWN

DATUM:	NAD83
UTM X: (meters)	426910.00
UTM Y: (meters)	3860488.00
UTM ZONE:	17
Latitude:	34° 53' 2" N
Longitude:	81° 47' 59" W



Date Printed: 11/26/2004

**SUB-RANGE NAME:** KD 500 Rifle Range **Complex Name:** Range Complex 1 **RMIS Range ID:** I04SC001603R03-SR02 **HISTORIC USE:** HISTORIC USE START YEAR END YEAR COMMENTS SMALL ARMS 1941 1947 N/A **CURRENT USE:** CURRENT USE START YEAR COMMENTS Residential - Single Family 1947 N/A Recreational 1947 N/A ACREAGE: Land: 1259 Tidal Water: 0 Inland Water: 0 1259 Total: **Tidal Water with Public Exposure Pathway:** No **MMR ACREAGE:** Identified: 0 Suspected: 1259 Not Suspected: 0 **RISK ASSESSMENT CODE:** Hazard Severity: V Hazard Probability: B **RAC Score:** 5 (RAC OVERRIDE: Small Arms Only Range) CLASSIFICATION(S): Training **Small Arms Range** RANGE / NON-RANGE: Range

# LAND USE RESTRICTIONS: Unrestricted Public Access

# CONSTRUCTION DATE: (YYYYMMDD) 19410110

#### THE FOLLOWING TYPES OF MUNITIONS WERE USED ON THIS RANGE: Conventional

**DESCRIPTION:** KD 500 Rifle Range, formerly Range 2, is located in the east central area of Camp Croft. The range fan stays within site boundaries and overlaps other range fans.

**COMMENTS:** KD 500 Rifle Range is the former Range 2 on Camp Croft, a 500 yd known distance rifle range. Ordnance use on the range is limited to small arms ammunition. The range fan used is that of a standard 500 vd known distance rifle range, as given in AR 750-10, January 1944. The range fan overlaps other range fans but does not extend beyond site boundaries. RAC 5 and NDAI are indicated due to exclusive use of small arms ammunition.

# HAVE THERE BEEN ANY DOCUMENTED INCIDENTS ON THIS RANGE? No.

Answer

#### **RANGE MUNITIONS:**

<b>MUNITIONS ID</b>	MUNITIONS	USED START DATE	USED END DATE
SMALL ARMS(CTT01)	Small Arms, General	194101	194704

#### **RANGE LAND ACCESS AND RESTRICTIONS:**

<b>RESTRICTION TYPE</b>	RESTRICTION	DESCRIPTION
А	NO CONTROLS	No known access controls
L	OTHER (Must Describe)	No known Land Use Restrictions

#### **RANGE OWNERS:**

OWNER	<b>OWNER DESCRIPTION</b>	LEASE	LEASE	<b>REVOCATION OF</b>
ΤΥΡΕ			TERMINATION	LAND
S	Croft State Park		NO	NO
0	numerous private		NO	NO
	owners			

#### **RANGE DEMOGRAPHICS:**

ΤΥΡΕ	ΝΑΜΕ	STATE	COUNTRY
CO	Spartanburg	SC	UNITED STATES
CT	Spartanburg	SC	UNITED STATES

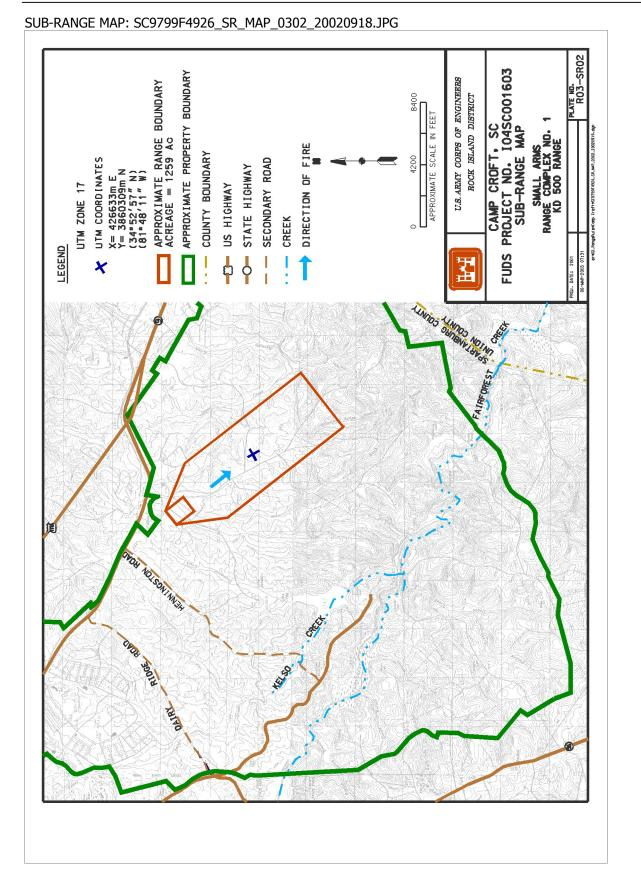
#### **SOIL TYPE:** SAND-SILT/SAND-CLAY

#### **TOPOGRAPHY:** GENTLY ROLLING

#### **VEGETATION:** FOREST

Avg Depth (in feet)25Drinking Water SupplyUNKNOWNRange Contamination from residue of munitionsUNKNOWN

DATUM:	NAD83
UTM X: (meters)	426633.00
UTM Y: (meters)	3860309.00
UTM ZONE:	17
Latitude:	34° 52′ 57″ N
Longitude:	81° 48' 10" W



Date Printed: 11/26/2004

**SUB-RANGE NAME:** Landscape Range **Complex Name:** Range Complex 1 RMIS Range ID: I04SC001603R03-SR03 **HISTORIC USE:** HISTORIC USE START YEAR END YEAR COMMENTS SMALL ARMS 1941 1947 N/A **CURRENT USE:** CURRENT USE START YEAR COMMENTS Residential - Single Family 1947 N/A Recreational 1947 N/A ACREAGE: Land: Tidal Water: Inland Water: Total: **Tidal Water with Public Exposure Pathway:** 

#### **MMR ACREAGE:**

Identified: 0 Suspected: 260 **Not Suspected:** 0

#### **RISK ASSESSMENT CODE:**

Hazard Severity:	V	
Hazard Probability:	В	
RAC Score:	5	(RAC OVERRIDE: Small Arms Only Range)

260

0

0

260

No

CLASSIFICATION(S): Training **Small Arms Range** 

**RANGE / NON-RANGE:** Range

#### LAND USE RESTRICTIONS: Unrestricted Public Access

#### CONSTRUCTION DATE: (YYYYMMDD) 19410110

Date Printed: 11/26/2004

#### THE FOLLOWING TYPES OF MUNITIONS WERE USED ON THIS RANGE: Conventional

**DESCRIPTION:** Landscape Range, formerly Range 3, is located in the north central area of Camp Croft on Dairy Ridge Road. The range fan stays within site boundaries and overlaps other range fans.

**COMMENTS:** Landscape Range is the former Range 3 on Camp Croft, a 1000" landscape range. Ordnance use on the range is limited to small arms ammunition. The range fan used is that of a standard landscape range as given in AR 750-10, January 1944. The range fan overlaps other range fans but does not extend beyond site boundaries. RAC 5 and NDAI are indicated due to exclusive use of small arms ammunition.

#### HAVE THERE BEEN ANY DOCUMENTED INCIDENTS ON THIS RANGE? No. Answer

#### **RANGE MUNITIONS:**

<b>MUNITIONS ID</b>	MUNITIONS	USED START DATE	USED END DATE
SMALL ARMS(CTT01)	Small Arms, General	194101	194704

#### **RANGE LAND ACCESS AND RESTRICTIONS:**

<b>RESTRICTION TYPE</b>	RESTRICTION	DESCRIPTION
А	NO CONTROLS	No known access controls
L	OTHER (Must Describe)	No known Land Use Restrictions

#### **RANGE OWNERS:**

Owner	<b>OWNER DESCRIPTION</b>	LEASE	LEASE	<b>REVOCATION OF</b>
ΤΥΡΕ			TERMINATION	LAND
S	Croft State Park		NO	NO
0	numerous private		NO	NO
	owners			

#### **RANGE DEMOGRAPHICS:**

ΤΥΡΕ	ΝΑΜΕ	STATE	COUNTRY
CO	Spartanburg	SC	UNITED STATES
CT	Spartanburg	SC	UNITED STATES

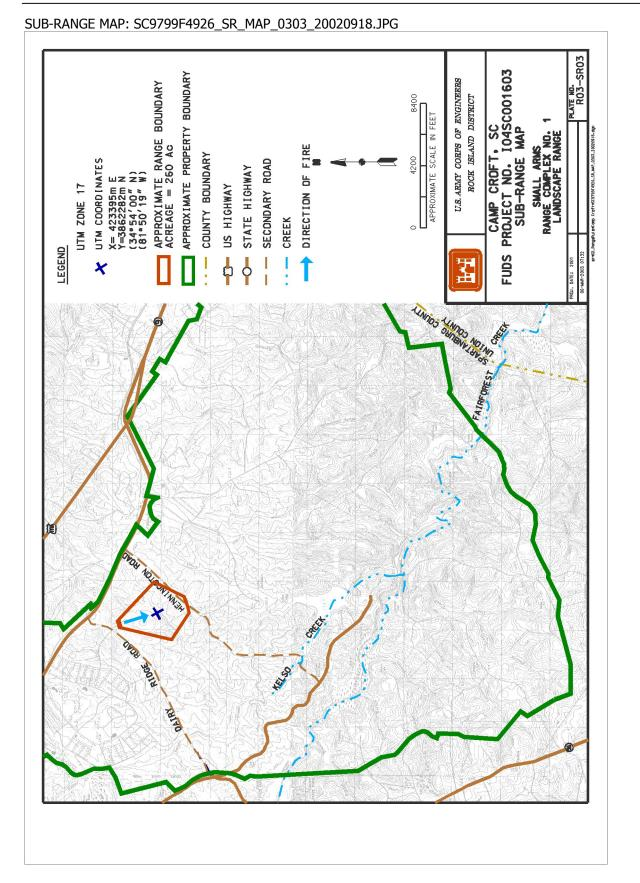
#### **SOIL TYPE:** SAND-SILT/SAND-CLAY

#### **TOPOGRAPHY:** GENTLY ROLLING

#### **VEGETATION:** FOREST

Avg Depth (in feet)25Drinking Water SupplyUNKNOWNRange Contamination from residue of munitionsUNKNOWN

DATUM:	NAD83
UTM X: (meters)	423395.00
UTM Y: (meters)	3862282.00
UTM ZONE:	17
Latitude:	34° 54' 0" N
Longitude:	81° 50' 18" W



**SUB-RANGE NAME:** AA Miniature Range **Complex Name:** Range Complex 1 RMIS Range ID: I04SC001603R03-SR04 **HISTORIC USE:** HISTORIC USE START YEAR END YEAR COMMENTS SMALL ARMS 1941 1947 N/A **CURRENT USE:** CURRENT USE START YEAR COMMENTS Residential - Single Family 1947 N/A Recreational 1947 N/A ACREAGE: Land: 599 Tidal Water: 0 **Inland Water:** 0 599 Total: **Tidal Water with Public Exposure Pathway:** No **MMR ACREAGE:** Identified: 0 Suspected: 599 Not Suspected: 0 **RISK ASSESSMENT CODE:** Hazard Severity: V Hazard Probability: B **RAC Score:** 5 (RAC OVERRIDE: Small Arms Only Range) CLASSIFICATION(S): Training **Small Arms Range** RANGE / NON-RANGE: Range

#### LAND USE RESTRICTIONS: Unrestricted Public Access

#### CONSTRUCTION DATE: (YYYYMMDD) 19410110

#### **THE FOLLOWING TYPES OF MUNITIONS WERE USED ON THIS RANGE:** Conventional

**DESCRIPTION:** AA Miniature Range, formerly Range 4, is located in the north central area of Camp Croft on Dairy Ridge Road. The range fan stays within site boundaries and overlaps other range fans.

**COMMENTS:** AA Miniature Range is the former Range 4 on Camp Croft. Ordnance use on the range is limited to small arms ammunition. The range fan used is that of a standard AA miniature range as given in AR 750-10, January 1944. The range fan overlaps other range fans but does not extend beyond site boundaries. RAC 5 and NDAI are indicated due to exclusive use of small arms ammunition.

# HAVE THERE BEEN ANY DOCUMENTED INCIDENTS ON THIS RANGE? No

Answer

#### **RANGE MUNITIONS:**

<b>MUNITIONS ID</b>	MUNITIONS	USED START DATE	USED END DATE
SMALL ARMS(CTT01)	Small Arms, General	194101	194704

#### **RANGE LAND ACCESS AND RESTRICTIONS:**

<b>RESTRICTION TYPE</b>	RESTRICTION	DESCRIPTION
Α	NO CONTROLS	No known access controls
L	OTHER (Must Describe)	No known Land Use Restrictions

#### **RANGE OWNERS:**

Owner	<b>OWNER DESCRIPTION</b>	LEASE	LEASE	<b>REVOCATION OF</b>
Түре			TERMINATION	Land
S	Croft State Park		NO	NO
0	numerous private		NO	NO
	owners			

#### **RANGE DEMOGRAPHICS:**

Түре	ΝΑΜΕ	STATE	COUNTRY
CO	Spartanburg	SC	UNITED STATES
CT	Spartanburg	SC	UNITED STATES

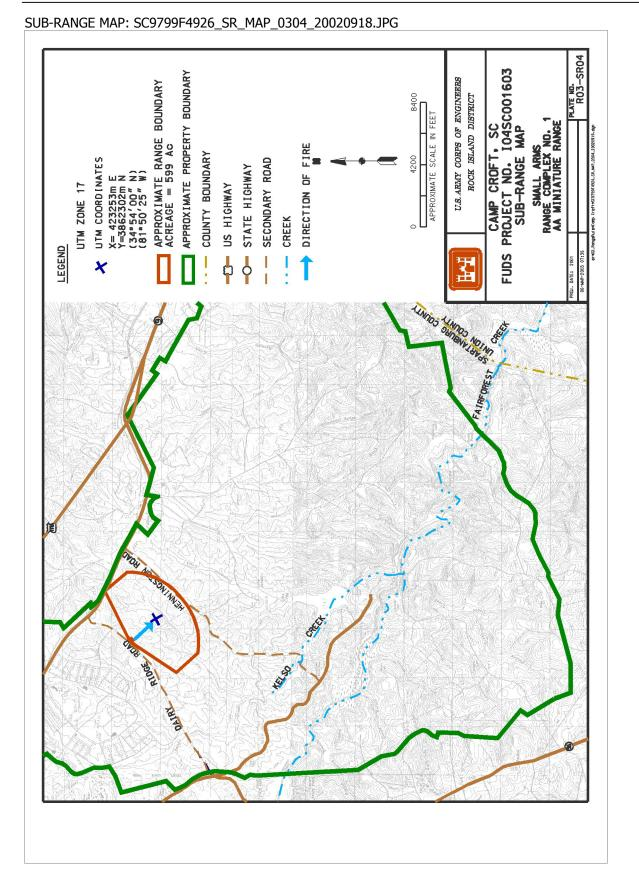
#### **SOIL TYPE:** SAND-SILT/SAND-CLAY

#### **TOPOGRAPHY:** GENTLY ROLLING

#### **VEGETATION:** FOREST

Avg Depth (in feet)25Drinking Water SupplyUNKNOWNRange Contamination from residue of munitionsUNKNOWN

DATUM:	NAD83
UTM X: (meters)	423253.00
UTM Y: (meters)	3862302.00
UTM ZONE:	17
Latitude:	34° 54' 0" N
Longitude:	81° 50' 24" W



Date Printed: 11/26/2004

#### **SUB-RANGE NAME:** Pistol Range **Complex Name:** Range Complex 1

RMIS Range ID: I04SC001603R03-SR05

HISTORIC USE:

HISTORIC USE	Start Year	END YEAR	COMMENTS
SMALL ARMS	1941	1947	N/A

#### **CURRENT USE:**

CURRENT USE	START YEAR	COMMENTS
Residential - Single Family	1947	N/A
Recreational	1947	N/A

ACREAGE:	
Land:	224
Tidal Water:	0
Inland Water:	0
Total:	224
Tidal Water with Public Exposure Pathway:	No

#### MMR ACREAGE:

 Identified:
 0

 Suspected:
 224

 Not Suspected:
 0

#### **RISK ASSESSMENT CODE:**

Hazard Severity:	V	
Hazard Probability:	В	
RAC Score:	5	(RAC OVERRIDE: Small Arms Only Range)

CLASSIFICATION(S): Training Small Arms Range

#### RANGE / NON-RANGE: Range

#### LAND USE RESTRICTIONS: Unrestricted Public Access

#### CONSTRUCTION DATE: (YYYYMMDD) 19410110

Date Printed: 11/26/2004

#### **THE FOLLOWING TYPES OF MUNITIONS WERE USED ON THIS RANGE:** Conventional

**DESCRIPTION:** Pistol Range, formerly Range 5, is located in the north central area of Camp Croft on Dairy Ridge Road. The range fan stays within site boundaries and overlaps other range fans.

**COMMENTS:** Pistol Range is the former Range 5 on Camp Croft. Ordnance use on the range is limited to small arms ammunition. The range fan used is that of a standard pistol range as given in AR 750-10, January 1944. The range fan overlaps other range fans but does not extend beyond site boundaries. RAC 5 and NDAI are indicated due to exclusive use of small arms ammunition.

# HAVE THERE BEEN ANY DOCUMENTED INCIDENTS ON THIS RANGE? No

Answer

#### **RANGE MUNITIONS:**

<b>MUNITIONS ID</b>	MUNITIONS	USED START DATE	USED END DATE
SMALL ARMS(CTT01)	Small Arms, General	194101	194704

#### **RANGE LAND ACCESS AND RESTRICTIONS:**

<b>RESTRICTION TYPE</b>	RESTRICTION	DESCRIPTION
Α	NO CONTROLS	No known access controls
L	OTHER (Must Describe)	No known Land Use Restrictions

#### **RANGE OWNERS:**

Owner	<b>OWNER DESCRIPTION</b>	LEASE	LEASE	<b>REVOCATION OF</b>
Түре			TERMINATION	Land
S	Croft State Park		NO	NO
0	numerous private		NO	NO
	owners			

#### **RANGE DEMOGRAPHICS:**

Түре	ΝΑΜΕ	STATE	COUNTRY
CO	Spartanburg	SC	UNITED STATES
CT	Spartanburg	SC	UNITED STATES

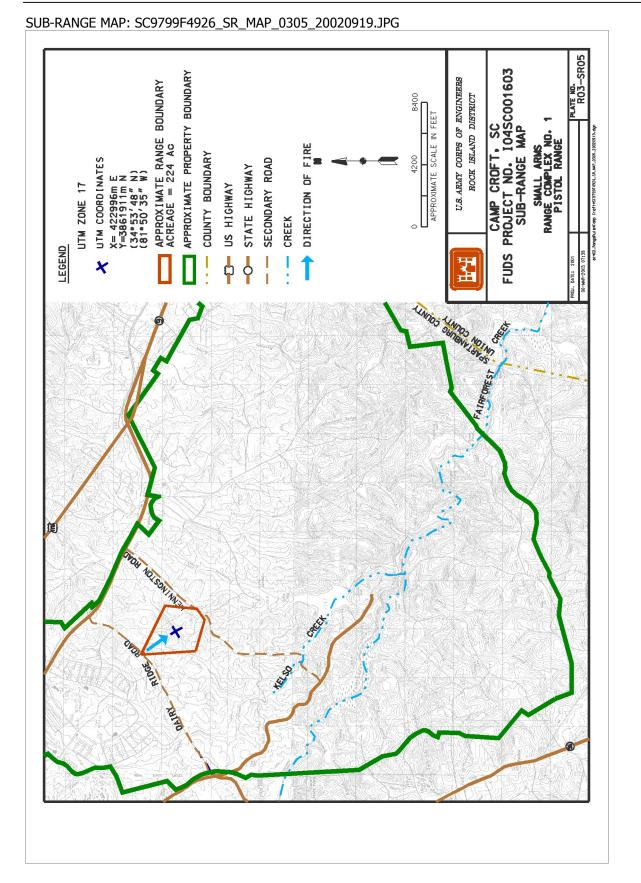
#### **SOIL TYPE:** SAND-SILT/SAND-CLAY

#### **TOPOGRAPHY:** GENTLY ROLLING

#### **VEGETATION:** FOREST

Avg Depth (in feet)25Drinking Water SupplyUNKNOWNRange Contamination from residue of munitionsUNKNOWN

DATUM:	NAD83
UTM X: (meters)	422996.00
UTM Y: (meters)	3861911.00
UTM ZONE:	17
Latitude:	34° 53' 48" N
Longitude:	81° 50' 34" W



**SUB-RANGE NAME:** 1000" MG Range **Complex Name:** Range Complex 1

RMIS Range ID: I04SC001603R03-SR06

HISTORIC USE:

HISTORIC USE	START YEAR	END YEAR	COMMENTS
SMALL ARMS	1941	1947	N/A

#### **CURRENT USE:**

CURRENT USE	START YEAR	COMMENTS
Residential - Single Family	1947	N/A
Recreational	1947	N/A

ACREAGE:	
Land:	
Tidal Water:	
Inland Water:	
Total:	

**Tidal Water with Public Exposure Pathway:** 

#### MMR ACREAGE:

 Identified:
 0

 Suspected:
 891

 Not Suspected:
 0

#### **RISK ASSESSMENT CODE:**

Hazard Severity:	V	
Hazard Probability:	В	
RAC Score:	5	(RAC OVERRIDE: Small Arms Only Range)

No

CLASSIFICATION(S): Training Small Arms Range

RANGE / NON-RANGE: Range

#### LAND USE RESTRICTIONS: Unrestricted Public Access

#### CONSTRUCTION DATE: (YYYYMMDD) 19410110

#### THE FOLLOWING TYPES OF MUNITIONS WERE USED ON THIS RANGE: Conventional

**DESCRIPTION:** 1000" MG Range, formerly Range 6, is located in the north central area of Camp Croft on Dairy Ridge Road. The range fan stays within site boundaries and overlaps other range fans.

**COMMENTS:** 1000" MG Range is the former Range 6 on Camp Croft, a 1000" machine gun range. Ordnance use on the range is limited to small arms ammunition. The range fan used is that of a standard 1000" machine gun range as given in AR 750-10, January 1944. The range fan overlaps other range fans but does not extend beyond site boundaries. RAC 5 and NDAI are indicated due to exclusive use of small arms ammunition.

# HAVE THERE BEEN ANY DOCUMENTED INCIDENTS ON THIS RANGE? No.

Answer

#### **RANGE MUNITIONS:**

<b>MUNITIONS ID</b>	MUNITIONS	USED START DATE	USED END DATE
SMALL ARMS(CTT01)	Small Arms, General	194101	194704

#### **RANGE LAND ACCESS AND RESTRICTIONS:**

<b>RESTRICTION TYPE</b>	RESTRICTION	DESCRIPTION
А	NO CONTROLS	No known access controls
L	OTHER (Must Describe)	No known Land Use Restrictions

#### **RANGE OWNERS:**

OWNER	<b>OWNER DESCRIPTION</b>	LEASE	LEASE	<b>REVOCATION OF</b>
ΤΥΡΕ			TERMINATION	LAND
S	Croft State Park		NO	NO
0	numerous private		NO	NO
	owners			

#### **RANGE DEMOGRAPHICS:**

ΤΥΡΕ	ΝΑΜΕ	STATE	COUNTRY
CO	Spartanburg	SC	UNITED STATES
CT	Spartanburg	SC	UNITED STATES

#### **SOIL TYPE:** SAND-SILT/SAND-CLAY

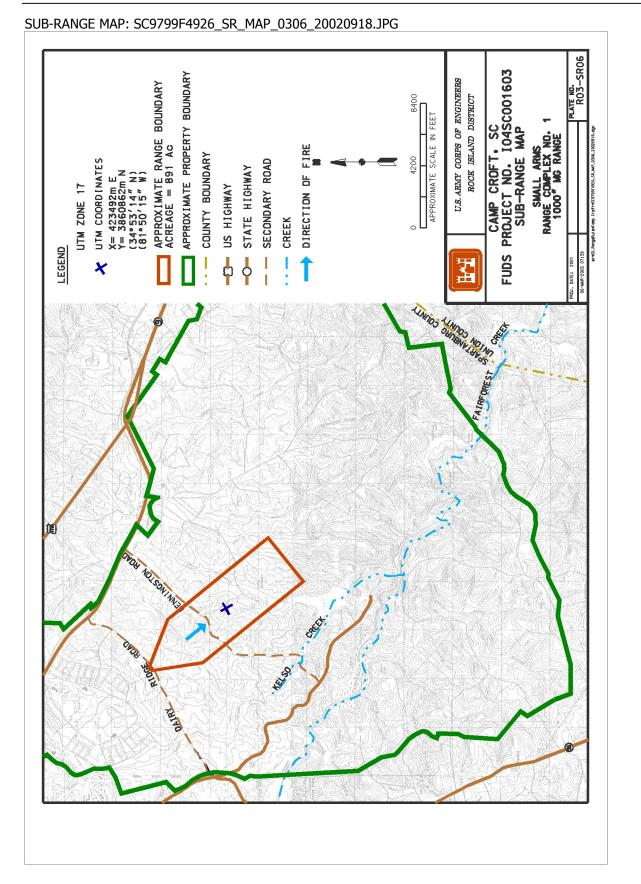
#### **TOPOGRAPHY:** GENTLY ROLLING

#### **VEGETATION:** FOREST

#### GROUNDWATER

Avg Depth (in feet)25Drinking Water SupplyUNKNOWNRange Contamination from residue of munitionsUNKNOWN

DATUM:	NAD83
UTM X: (meters)	423492.00
UTM Y: (meters)	3860862.00
UTM ZONE:	17
Latitude:	34° 53' 14" N
Longitude:	81° 50' 14" W



SUB-RANGE NAME: Rifle Range Complex Name: Range Complex 1			
RMIS Range ID: I04SC00	1603R03-SR0	7	
HISTORIC USE: HISTORIC USE START YEAR SMALL ARMS 1941	<b>END YEAR</b> 1947	<b>Comments</b> N/A	
<b>CURRENT USE:</b> <b>CURRENT USE</b> Residential - Single Family Recreational	<b>Start Year</b> 1947 1947	<b>Comments</b> N/A N/A	
ACREAGE: Land: Tidal Water: Inland Water: Total: Tidal Water with Public	Exposure Pa	1259 0 0 1259 <b>thway:</b> No	
MMR ACREAGE:Identified:0Suspected:1259Not Suspected:0			
RISK ASSESSMENT CODE:Hazard Severity:VHazard Probability:BRAC Score:5(RAC OVERRIDE: Small Arms Only Range)			
CLASSIFICATION(S): Training Small Arms Range			
RANGE / NON-RANGE: R	lange		

## LAND USE RESTRICTIONS: Unrestricted Public Access

### CONSTRUCTION DATE: (YYYYMMDD) 19410110

#### **THE FOLLOWING TYPES OF MUNITIONS WERE USED ON THIS RANGE:** Conventional

**DESCRIPTION:** Rifle Range, formerly Range 7, is located in the north central area of Camp Croft on Dairy Ridge Road. The range fan stays within site boundaries and overlaps other range fans.

**COMMENTS:** Rifle Range is the former Range 7 on Camp Croft. Ordnance use on the range is limited to small arms ammunition. Historical documents do not indicate the specific type of rifle range it was, so the range fan used is that of a 500 yard known distance rifle range as given in AR 750-10, January 1944. The range fan overlaps other range fans but does not extend beyond site boundaries. RAC 5 and NDAI are indicated due to exclusive use of small arms ammunition.

# HAVE THERE BEEN ANY DOCUMENTED INCIDENTS ON THIS RANGE? No

Answer

#### **RANGE MUNITIONS:**

<b>MUNITIONS ID</b>	MUNITIONS	USED START DATE	USED END DATE
SMALL ARMS(CTT01)	Small Arms, General	194101	194704

#### **RANGE LAND ACCESS AND RESTRICTIONS:**

<b>RESTRICTION TYPE</b>	RESTRICTION	DESCRIPTION
А	NO CONTROLS	No known access controls
L	OTHER (Must Describe)	No known Land Use Restrictions

#### **RANGE OWNERS:**

OWNER	<b>OWNER DESCRIPTION</b>	LEASE	LEASE	<b>REVOCATION OF</b>
ΤΥΡΕ			TERMINATION	LAND
S	Croft State Park		NO	NO
0	numerous private		NO	NO
	owners			

#### **RANGE DEMOGRAPHICS:**

ΤΥΡΕ	ΝΑΜΕ	STATE	COUNTRY
CO	Spartanburg	SC	UNITED STATES
CT	Spartanburg	SC	UNITED STATES

#### **SOIL TYPE:** SAND-SILT/SAND-CLAY

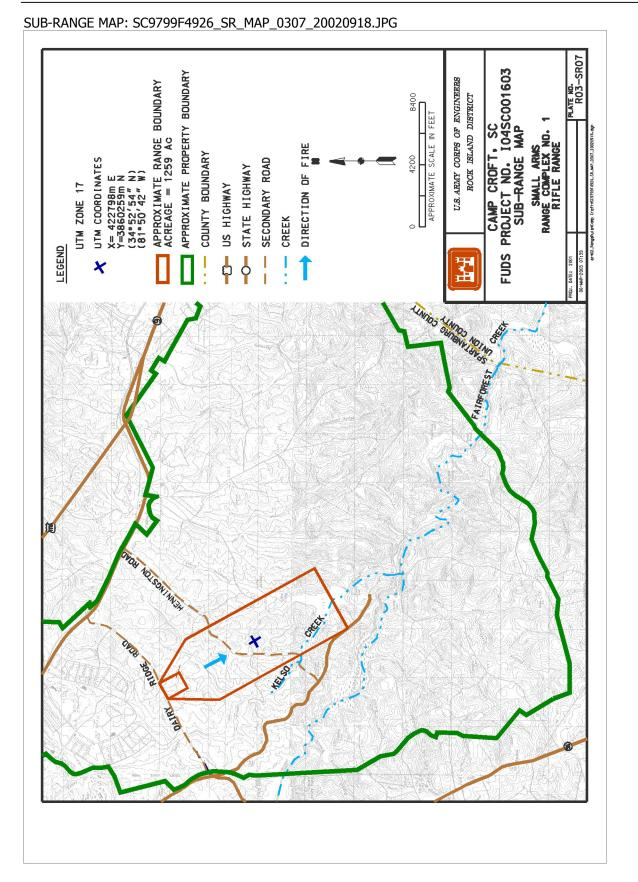
#### **TOPOGRAPHY:** GENTLY ROLLING

#### **VEGETATION:** FOREST

#### GROUNDWATER

Avg Depth (in feet)25Drinking Water SupplyUNKNOWNRange Contamination from residue of munitionsUNKNOWN

DATUM:	NAD83
UTM X: (meters)	422798.00
UTM Y: (meters)	3860259.00
UTM ZONE:	17
Latitude:	34° 52' 54" N
Longitude:	81° 50' 41" W



**SUB-RANGE NAME:** Machine Gun Range **Complex Name:** Range Complex 1

RMIS Range ID: I04SC001603R03-SR08

HISTORIC USE:HISTORIC USESTART YEAREND YEARCOMMENTSSMALL ARMS19411947N/A

#### **CURRENT USE:**

CURRENT USE	START YEAR	COMMENTS
Residential - Single Family	1947	N/A
Recreational	1947	N/A

ACREAGE:	
Land:	8355
Tidal Water:	0
Inland Water:	0
Total:	8355
Tidal Water with Public Exposure Pathway:	No

#### **MMR ACREAGE:**

 Identified:
 0

 Suspected:
 8355

 Not Suspected:
 0

#### **RISK ASSESSMENT CODE:**

Hazard Severity:	V	
Hazard Probability:	В	
RAC Score:	5	(RAC OVERRIDE: Small Arms Only Range)

CLASSIFICATION(S): Training Small Arms Range

RANGE / NON-RANGE: Range

#### LAND USE RESTRICTIONS: Unrestricted Public Access

#### CONSTRUCTION DATE: (YYYYMMDD) 19410110

#### THE FOLLOWING TYPES OF MUNITIONS WERE USED ON THIS RANGE: Conventional

**DESCRIPTION:** Machine Gun Range, formerly Range 8, is located in the north central area of Camp Croft on Dairy Ridge Road. A portion of the range fan lies outside of site boundaries and overlaps other range fans.

**COMMENTS:** Machine Gun Range is the former Range 8 on Camp Croft. Ordnance use on the range is limited to small arms ammunition. Historical documents do not indicate the specific type of machie gun range it was, so the range fan used is that of a combat/field machine gun range as given in AR 750-10, January 1944. The range fan overlaps other range fans and the extreme right limit of the range fan extends beyond site boundaries. RAC 5 and NDAI are indicated due to exclusive use of small arms ammunition.

# HAVE THERE BEEN ANY DOCUMENTED INCIDENTS ON THIS RANGE? No Answer

#### **RANGE MUNITIONS:**

<b>MUNITIONS ID</b>	MUNITIONS	USED START DATE	USED END DATE
SMALL ARMS(CTT01)	Small Arms, General	194101	194704
SMALL ARMS(CTT01)	50 Cal. Machine Gun		

#### **RANGE LAND ACCESS AND RESTRICTIONS:**

<b>RESTRICTION TYPE</b>	RESTRICTION	DESCRIPTION
Α	NO CONTROLS	No known access controls
L	OTHER (Must Describe)	No known Land Use Restrictions

#### **RANGE OWNERS:**

OWNER	<b>OWNER DESCRIPTION</b>	LEASE	LEASE	<b>REVOCATION OF</b>
ΤΥΡΕ			TERMINATION	LAND
S	Croft State Park		NO	NO
0	numerous private		NO	NO
	owners			

#### **RANGE DEMOGRAPHICS:**

ΤΥΡΕ	ΝΑΜΕ	STATE	COUNTRY
CO	Spartanburg	SC	UNITED STATES
СТ	Spartanburg	SC	UNITED STATES

#### **SOIL TYPE:** SAND-SILT/SAND-CLAY

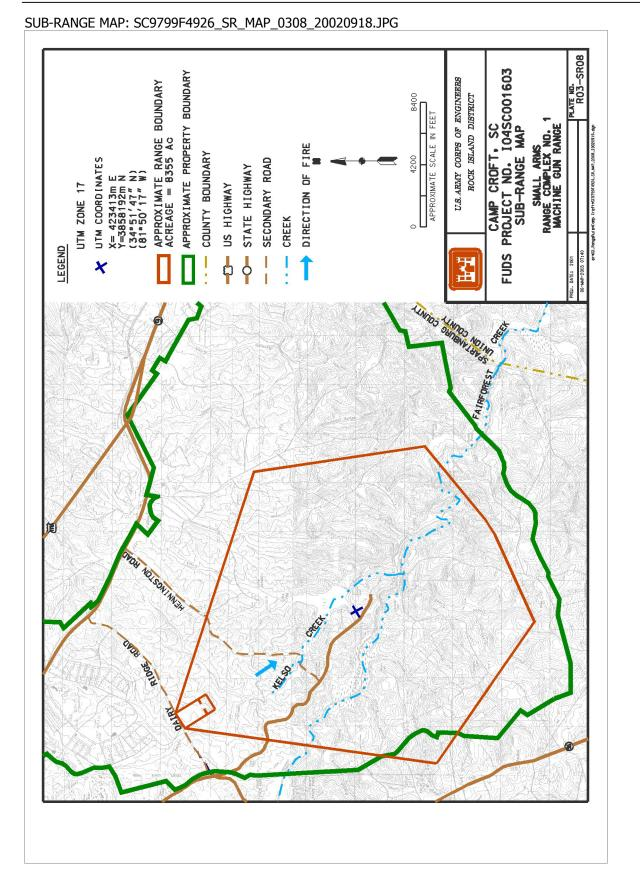
#### **TOPOGRAPHY:** GENTLY ROLLING

#### **VEGETATION:** FOREST

#### GROUNDWATER

Avg Depth (in feet)25Drinking Water SupplyUNKNOWNRange Contamination from residue of munitionsUNKNOWN

DATUM:	NAD83
UTM X: (meters)	423413.00
UTM Y: (meters)	3858192.00
UTM ZONE:	17
Latitude:	34° 51' 47" N
Longitude:	81° 50' 16" W



0

0

No

SUB-RANGE NAME: 60mm/81mm Mortar Range **Complex Name:** Range Complex 1

RMIS Range ID: I04SC001603R03-SR09

**HISTORIC USE:** HISTORIC USE START YEAR END YEAR COMMENTS MORTAR 1941 1947 N/A

#### **CURRENT USE:**

CURRENT USE	START YEAR	COMMENTS
Residential - Single Family	1947	N/A
Recreational	1947	N/A

#### ACREAGE: Land: 1866 Tidal Water: Inland Water: Total: 1866 **Tidal Water with Public Exposure Pathway:**

#### **MMR ACREAGE:**

Identified: 0 Suspected: 1866 Not Suspected: 0

#### **RISK ASSESSMENT CODE:**

**Hazard Severity:** Π **Hazard Probability:** В **RAC Score:** 2

**CLASSIFICATION(S):** Training

**RANGE / NON-RANGE:** Range

#### LAND USE RESTRICTIONS: Unrestricted Public Access

#### CONSTRUCTION DATE: (YYYYMMDD) 19410110

THE FOLLOWING TYPES OF MUNITIONS WERE USED ON THIS RANGE: Conventional

**DESCRIPTION:** 60mm/81mm Mortar Range, formerly Range 8, is located in the north central area of Camp Croft on Dairy Ridge Road. The range fan stays within site boundaries and overlaps other range fans.

**COMMENTS:** 60mm/81mm Mortar Range is the former Range 9 on Camp Croft. Ordnance use on the range includes all types of 60mm and 81mm mortars. The range fan used is that of a standard mortar range as given in AR 750-10, January 1944. The range fan overlaps other ranges but does not extend beyond site boundaries. The range received a RAC score of 2 due to the potential presence of mortar rounds in the area.

# HAVE THERE BEEN ANY DOCUMENTED INCIDENTS ON THIS RANGE? No Answer

# RANGE MUNITIONS:

MUNITIONS ID	MUNITIONS	Used Start Date	Used End Date
MORTARS, HE(CTT22)	81mm, HE, M43	194101	194704
MORTARS, HE(CTT22)	60mm, HE, M49	194101	194704
MORTARS, HE(CTT22)	81mm, HE, M56	194101	194704
MORTARS, (INCENDIARY,	60mm, Illum,	194101	194704
ILLUMINATION, SMOKE)(CTT23)	M83		
MORTARS, (INCENDIARY,	81mm, Illum,	194101	194704
ILLUMINATION, SMOKE)(CTT23)	M301A2		
MORTARS, (WP)(CTT24)	60mm, Smoke, WP, 302	194101	194704
MORTARS, (WP)(CTT24)	81mm, Smoke, WP, M57	194101	194704
MORTARS, PRACTICE(CTT25)	60mm, Practice, M50A2	194101	194704

#### **RANGE LAND ACCESS AND RESTRICTIONS:**

<b>RESTRICTION TYPE</b>	RESTRICTION	DESCRIPTION
А	NO CONTROLS	No known access controls
L	OTHER (Must Describe)	No known Land Use Restrictions

#### **RANGE OWNERS:**

OWNER	Owner	LEASE	LEASE	<b>REVOCATION OF</b>
ΤΥΡΕ	DESCRIPTION		TERMINATION	Land
S	Croft State Park		NO	NO

#### **RANGE DEMOGRAPHICS:**

TYPE NAME STATE COUNTRY

COSpartanburgSCUNITED STATESCTSpartanburgSCUNITED STATES

**SOIL TYPE:** SAND-SILT/SAND-CLAY

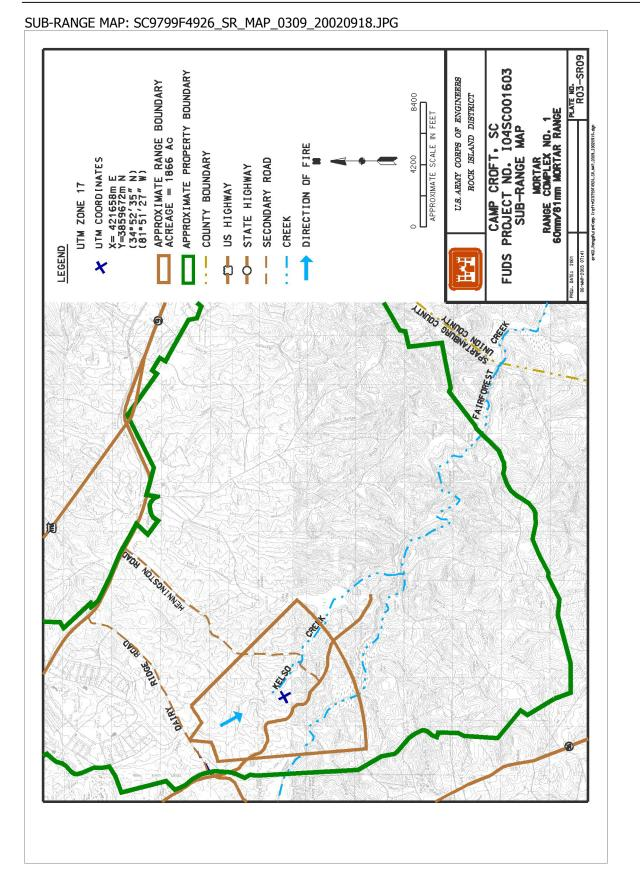
**TOPOGRAPHY:** GENTLY ROLLING

**VEGETATION:** FOREST

#### GROUNDWATER

Avg Depth (in feet)25Drinking Water SupplyUNKNOWNRange Contamination from residue of munitionsUNKNOWN

DATUM:	NAD83		
UTM X: (meters)	421658.00		
UTM Y: (meters)	3859672.00		
UTM ZONE:	17		
Latitude:	34° 52' 35" N		
Longitude:	81° 51' 26" W		



SUB-RANGE NAME: 1000" AT Range Complex Name: Range Complex 1				
RMIS Range ID: 104SC0016	03R03-SR1	0		
HISTORIC USE:HISTORIC USESTART YEARSMALL ARMS1941	<b>End Year</b> 1947	<b>Comments</b> N/A		
Residential - Single Family 19		<b>Comments</b> N/A N/A		
ACREAGE: Land: Tidal Water: Inland Water: Total: Tidal Water with Public Ex	posure Pa	482 0 0 482 <b>thway:</b> No		
MMR ACREAGE:Identified:0Suspected:482Not Suspected:0				
<b>RISK ASSESSMENT CODE:</b> Hazard Severity:VHazard Probability:BRAC Score:5	RAC OVER	RIDE: Small Arms Only Range)		
CLASSIFICATION(S): Training Small Arms Range				
RANGE / NON-RANGE: Rar	nge			

### LAND USE RESTRICTIONS: Unrestricted Public Access

### CONSTRUCTION DATE: (YYYYMMDD) 19410110

#### **THE FOLLOWING TYPES OF MUNITIONS WERE USED ON THIS RANGE:** Conventional

**DESCRIPTION:** 1000" AT Range, formerly Range 10, is located in the north central area of Camp Croft on Dairy Ridge Road. The range fan stays within site boundaries and overlaps other range fans.

**COMMENTS:** 1000" AT Range is the former Range 10 on Camp Croft, a 1000" antitank range. Ordnance use on the range is limited to small arms ammunition. The range fan used is that of a standard 1000" anti-tank range as given in AR 750-10, January 1944. The range fan overlaps other range fans but does not extend beyond site boundaries. RAC 5 and NDAI are indicated due to exclusive use of small arms ammunition.

# HAVE THERE BEEN ANY DOCUMENTED INCIDENTS ON THIS RANGE? No Answer

# RANGE MUNITIONS:

MUNITIONS ID	MUNITIONS	USED START DATE	Used End Date
SMALL ARMS(CTT01)	Small Arms, General	194101	194704

#### RANGE LAND ACCESS AND RESTRICTIONS:

<b>RESTRICTION TYPE</b>	RESTRICTION	DESCRIPTION
Α	NO CONTROLS	No known access controls
L	OTHER (Must Describe)	No known Land Use Restrictions

#### **RANGE OWNERS:**

OWNER	Owner	LEASE	LEASE	<b>REVOCATION OF</b>
ΤΥΡΕ	DESCRIPTION		TERMINATION	Land
S	Croft State Park		NO	NO

#### **RANGE DEMOGRAPHICS:**

ΤΥΡΕ	ΝΑΜΕ	STATE	COUNTRY
СТ	Spartanburg	SC	UNITED STATES
CO	Spartanburg	SC	UNITED STATES

**SOIL TYPE:** SAND-SILT/SAND-CLAY

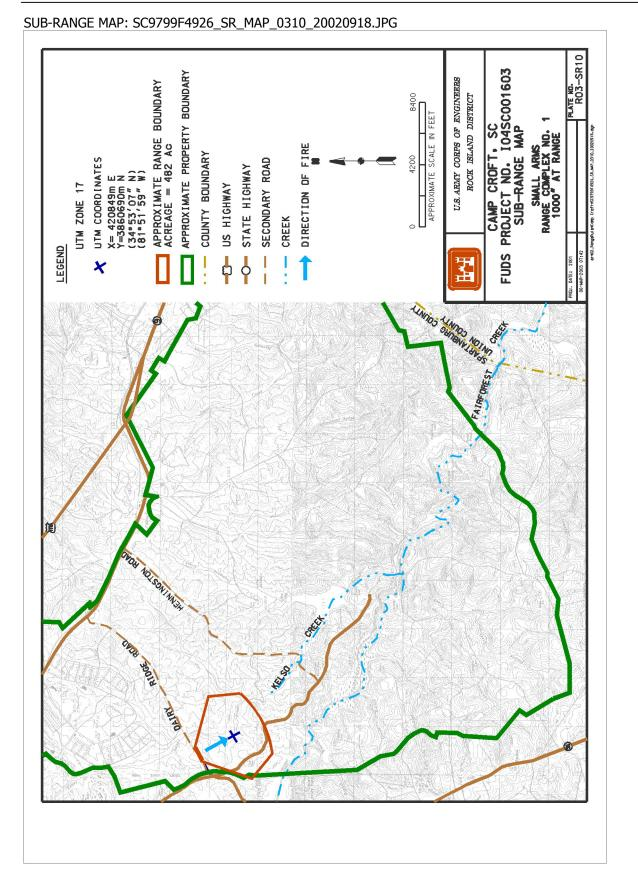
TOPOGRAPHY: GENTLY ROLLING

**VEGETATION:** FOREST

#### GROUNDWATER

Avg Depth (in feet)25Drinking Water SupplyUNKNOWNRange Contamination from residue of munitionsUNKNOWN

DATUM:	NAD83	
UTM X: (meters)	420849.00	
UTM Y: (meters)	3860690.00	
UTM ZONE:	17	
Latitude:	34° 53' 7" N	
Longitude:	81° 51' 58" W	



**SUB-RANGE NAME:** Moving Target AT Range **Complex Name:** Range Complex 1

**RMIS Range ID:** I04SC001603R03-SR11

<b>HISTORIC USE:</b> <b>HISTORIC USE</b> RIFLE GRENADE, ANTI-TAN	IK ROCKET	<b>Start Year</b> 1941	<b>End Year</b> 1947	<b>Comments</b> N/A
<b>CURRENT USE:</b> <b>CURRENT USE</b> Residential - Single Family Recreational		r <b>Comments</b> N/A N/A		
ACREAGE: Land: Tidal Water: Inland Water: Total: Tidal Water with Public	Exposure F	20	)9 0 09 )9	
MMR ACREAGE:Identified:0Suspected:209Not Suspected:0				
RISK ASSESSMENT CODHazard Severity:IIHazard Probability:BRAC Score:2				
CLASSIFICATION(S): Training				

RANGE / NON-RANGE: Range

#### LAND USE RESTRICTIONS: Unrestricted Public Access

#### CONSTRUCTION DATE: (YYYYMMDD) 19410110

**THE FOLLOWING TYPES OF MUNITIONS WERE USED ON THIS RANGE:** Conventional **DESCRIPTION:** Moving Target AT Range, formerly Range 11, is located in the north central area of Camp Croft on Dairy Ridge Road. A portion of the range fan lies outside of site boundaries and overlaps other range fans.

**COMMENTS:** Moving Target AT Range is the former Range 11 on Camp Croft, a moving target anti-tank range. Ordnance use on the range is believed ot have included rifle grenades and 2.36 inch rockets. The range fan used is that of a standard moving target anti-tank range as given in AR 750-10, January 1944. The range fan overlaps other range fans and the right limit of the range fans extends beyond site boundaries. The range received a RAC score of 2 due to the potential for rifle grenades and 2.36 inch rockets to exist there.

# HAVE THERE BEEN ANY DOCUMENTED INCIDENTS ON THIS RANGE? No Answer

- -

# RANGE MUNITIONS:

MUNITIONS ID	MUNITIONS	Used Start Date	Used End Date
GROUND ROCKETS, LIVE(CTT11)	M6A3, Rocket, HEAT, 2.36-inch	194101	194704
GROUND ROCKETS, LIVE(CTT11)	M6A1, Rocket, HEAT, 2.36-inch	194101	194704
RIFLE GRENADES, LIVE(CTT12)	M9A1, Rifle Grenade, Anti-Tank	194101	194704
GROUND ROCKETS, RIFLE GRENADES, PRACTICE(CTT15)	M11A2, Practice Rifle Grenade	194101	194704
GROUND ROCKETS, RIFLE GRENADES, PRACTICE(CTT15)	M7A1, Practice Rocket, 2.36-inch	194101	194704
GROUND ROCKETS, RIFLE GRENADES, PRACTICE(CTT15)	M7A3, Practice Rocket, 2.36-inch	194101	194704

#### **RANGE LAND ACCESS AND RESTRICTIONS:**

<b>RESTRICTION TYPE</b>	RESTRICTION	DESCRIPTION
Α	NO CONTROLS	No known access controls
L	OTHER (Must Describe)	No known Land Use Restrictions

#### **RANGE OWNERS:**

OWNER	Owner	LEASE	LEASE	<b>REVOCATION OF</b>
ΤΥΡΕ	DESCRIPTION		TERMINATION	Land
S	Croft State Park		NO	NO

#### **RANGE DEMOGRAPHICS:**

TYPE NAME STATE COUNTRY

СТ	Spartanburg	SC	UNITED STATES
CO	Spartanburg	SC	UNITED STATES

**SOIL TYPE:** SAND-SILT/SAND-CLAY

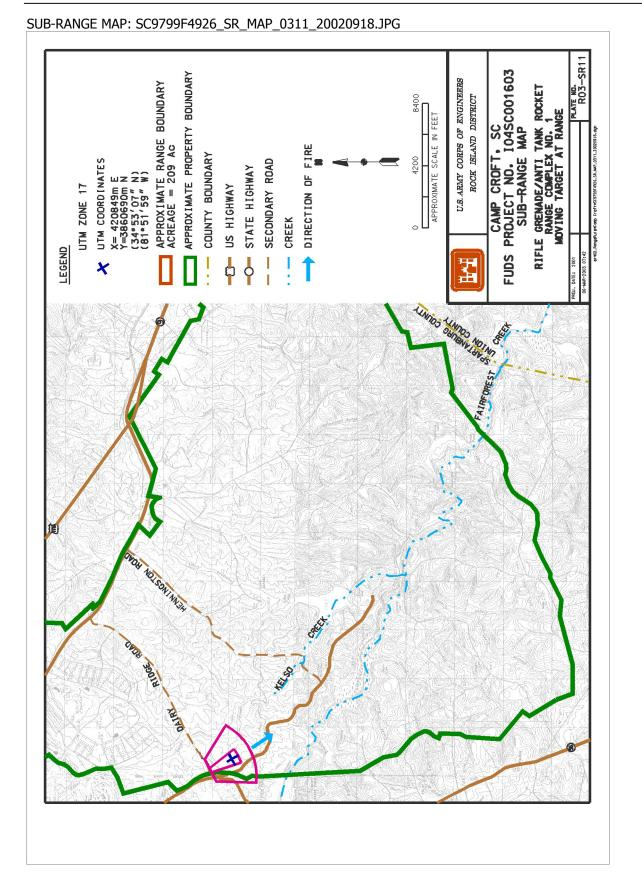
**TOPOGRAPHY:** GENTLY ROLLING

**VEGETATION:** FOREST

#### GROUNDWATER

Avg Depth (in feet)25Drinking Water SupplyUNKNOWNRange Contamination from residue of munitionsUNKNOWN

DATUM:	NAD83
UTM X: (meters)	420849.00
UTM Y: (meters)	3860690.00
UTM ZONE:	17
Latitude:	34° 53' 7" N
Longitude:	81° 51' 58" W



SUB-RANGE NA Complex Name		-	
RMIS Range ID	: I04SC0016	503R03-SR1	2
HISTORIC USE: HISTORIC USE S SMALL ARMS 1	START YEAR	<b>End Year</b> 1947	<b>Comments</b> N/A
<b>CURRENT USE:</b> <b>CURRENT USE</b> Residential - Sing Recreational	le Family 1	<b>Start Year</b> .947 .947	<b>Comments</b> N/A N/A
ACREAGE: Land: Tidal Water: Inland Water: Total: Tidal Water wit	th Public Ex	kposure Pa	2797 0 0 2797 <b>thway:</b> No
MMR ACREAGE Identified: Suspected: Not Suspected:	0 2797		
RISK ASSESSMENT CODE:Hazard Severity:VHazard Probability:BRAC Score:5(RAC OVERRIDE: Small Arms Only Range)			
CLASSIFICATIC Training Small Arms Rar			
RANGE / NON-RANGE: Range			

### LAND USE RESTRICTIONS: Unrestricted Public Access

### CONSTRUCTION DATE: (YYYYMMDD) 19410110

#### THE FOLLOWING TYPES OF MUNITIONS WERE USED ON THIS RANGE: Conventional

**DESCRIPTION:** Combat Range, formerly Range 15, is located in the west central area of Camp Croft. The range fan stays within site boundaries and overlaps other range fans.

**COMMENTS:** Combat Range is the former Range 15 on Camp Croft. Ordnance use on the range is limited to small arms ammunition. Historical documents do not indicate the specific type of combat range it was, so the range fan used is that of a combat/field rifle/light machine gun range as given in AR 750-10, January 1944. The range fan overlaps other range fans but does not extend beyond site boundaries. RAC 5 and NDAI are indicated due to exclusive use of small arms ammunition.

# HAVE THERE BEEN ANY DOCUMENTED INCIDENTS ON THIS RANGE? No

Answer

#### **RANGE MUNITIONS:**

<b>MUNITIONS ID</b>	MUNITIONS	USED START DATE	USED END DATE
SMALL ARMS(CTT01)	Small Arms, General	194101	194704

#### **RANGE LAND ACCESS AND RESTRICTIONS:**

<b>RESTRICTION TYPE</b>	RESTRICTION	DESCRIPTION
А	NO CONTROLS	No known access controls
L	OTHER (Must Describe)	No known Land Use Restrictions

#### **RANGE OWNERS:**

Owner	<b>OWNER DESCRIPTION</b>	LEASE	LEASE	<b>REVOCATION OF</b>
ΤΥΡΕ			TERMINATION	LAND
S	Croft State Park		NO	NO
0	numerous private		NO	NO
	owners			

#### **RANGE DEMOGRAPHICS:**

ΤΥΡΕ	ΝΑΜΕ	STATE	COUNTRY
CO	Spartanburg	SC	UNITED STATES
CT	Spartanburg	SC	UNITED STATES

#### **SOIL TYPE:** SAND-SILT/SAND-CLAY

#### **TOPOGRAPHY:** GENTLY ROLLING

#### **VEGETATION:** FOREST

#### GROUNDWATER

Avg Depth (in feet)25Drinking Water SupplyUNKNOWNRange Contamination from residue of munitionsUNKNOWN

DATUM:	NAD83
UTM X: (meters)	427350.00
UTM Y: (meters)	3859848.00
UTM ZONE:	17
Latitude:	34° 52' 42" N
Longitude:	81° 47' 41" W

