

Former Camp Croft, Spartanburg, SC MMRP Project Locations Project 06
Rocket and Rifle Grenade Area (109 ac.)

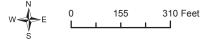
**KEY** 

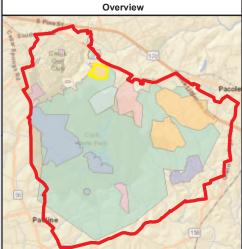
Former Camp Croft Boundary

Project 06: Rocket and Rifle Grenade Area

Project 05: Range Complex Remaining Lands

Project 12: Gas Chamber and Cantonment AoPIs





Source(s) USAESCH, Esri

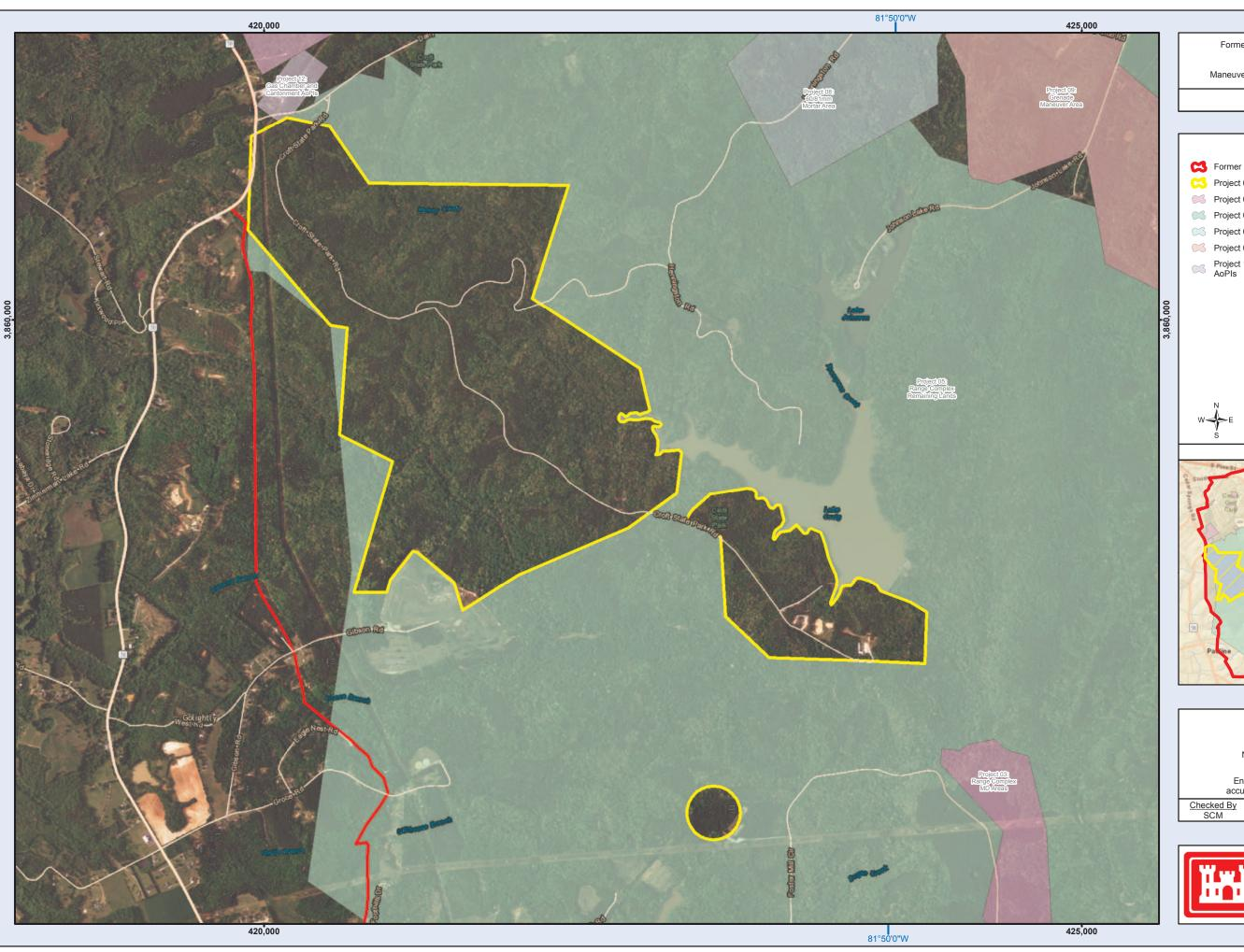
**Projection** NAD 1983 UTM Zone 17N

## Note(s)

Engineering scale may only be accurate on a map size of 11 x 17.

Checked By SCM Engineering Scale 1 in = 300 ft Drawn By ATD





Former Camp Croft, Spartanburg, SC MMRP Project Locations Project 07

Maneuver Area/Croft State Park (1277 ac.)

### **KEY**

Former Camp Croft Boundary

Project 07: Maneuver Area/Croft State


Project 03: Range Complex MD

Project 05: Range Complex Remaining Lands

Project 08: 60/81mm Mortar

Project 09: Grenade Maneuver

Project 12: Gas Chamber and Cantonment AoPIs



# Overview

## Source(s) USAESCH, Esri

<u>Projection</u> NAD 1983 UTM Zone 17N

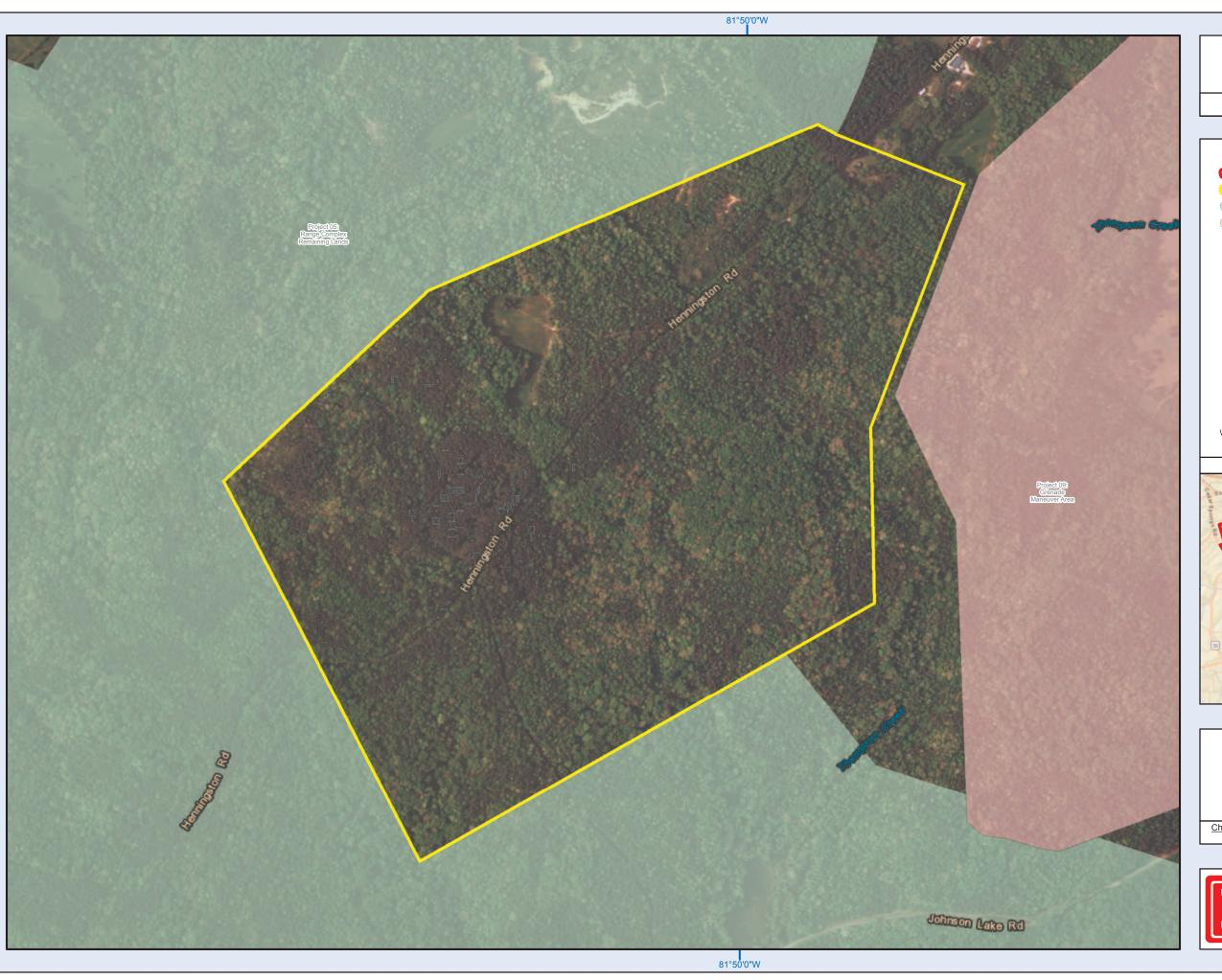
## Note(s)

Engineering scale may only be accurate on a map size of 11 x 17.

Engineering Scale 1 in = 1,800 ft

Drawn By ATD





Former Camp Croft, Spartanburg, SC MMRP Project Locations Project 08 60/81mm Mortar Area (301 ac.)

**KEY** 

Former Camp Croft Boundary

Project 08: 60/81mm Mortar

Project 05: Range Complex Remaining Lands

Project 09: Grenade Maneuver

312.5 625 Feet



Source(s) USAESCH, Esri

**Projection** NAD 1983 UTM Zone 17N

## Note(s)

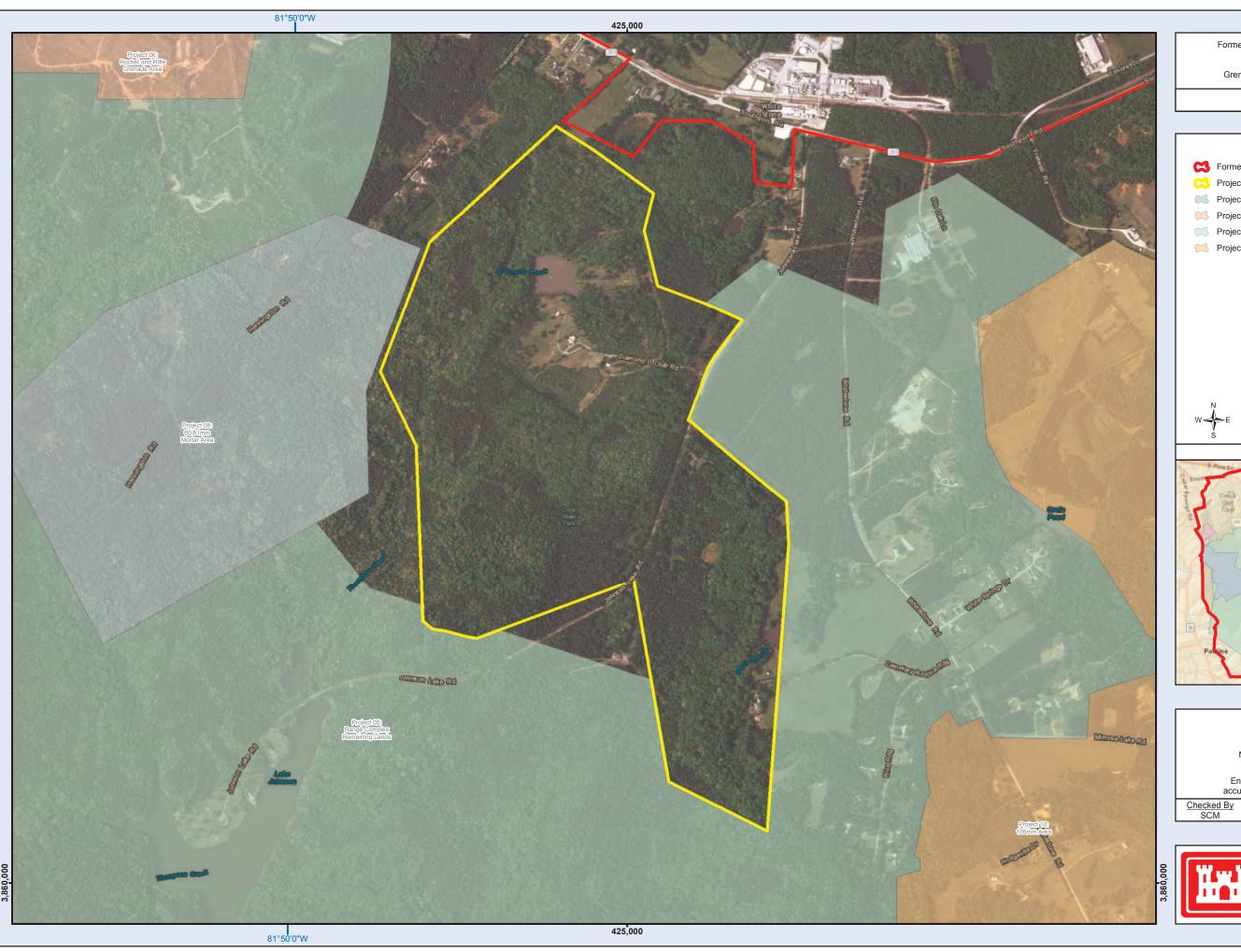
Engineering scale may only be accurate on a map size of 11 x 17.

Checked By SCM

Engineering Scale
1 in = 600 ft

Drawn By ATD





Former Camp Croft, Spartanburg, SC MMRP Project Locations Project 09
Grenade Maneuver Area (451 ac.)

## **KEY**

Former Camp Croft Boundary


Project 09: Grenade Maneuver Area

Project 05: Range Complex Remaining Lands

Project 06: Rocket and Rifle Grenade Area

Project 08: 60/81mm Mortar Area

Project 10: 105mm Area



# Overview

## Source(s) USAESCH, Esri

**Projection** NAD 1983 UTM Zone 17N

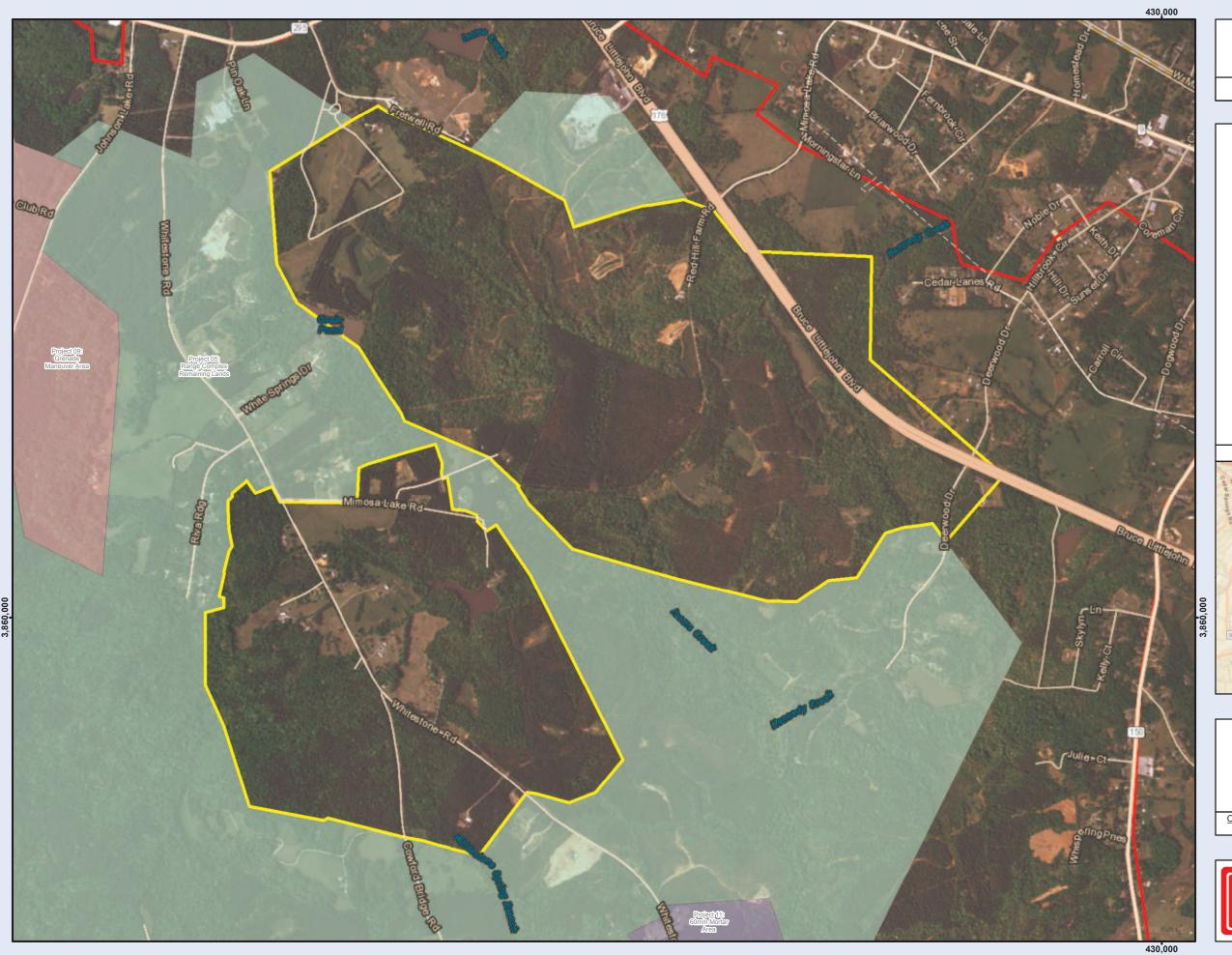
## Note(s)

Engineering scale may only be accurate on a map size of 11 x 17.

Engineering Scale
1 in = 1,000 ft

Drawn By ATD





Former Camp Croft, Spartanburg, SC MMRP Project Locations Project 10 105mm Area (1400 ac.)

Figure 2-2

**KEY** 


Former Camp Croft Boundary

Project 10: 105mm Area

Project 05: Range Complex Remaining Lands

Project 09: Grenade Maneuver Area

Project 11: 60mm Mortar Area





Source(s)
USAESCH, Esri **Projection** 

NAD 1983 UTM Zone 17N Note(s)

Engineering scale may only be accurate on a map size of 11 x 17.

Checked By SCM

Engineering Scale 1 in = 1,300 ft

Drawn By ATD






Former Camp Croft, Spartanburg, SC MMRP Project Locations Project 11 60mm Mortar Area (303 ac.)

**KEY** 

Former Camp Croft Boundary

Project 11: 60mm Mortar Area

Project 05: Range Complex Remaining Lands



# Overview

Source(s) USAESCH, Esri

<u>Projection</u> NAD 1983 UTM Zone 17N

Note(s)
Engineering scale may only be accurate on a map size of 11 x 17.

Checked By SCM

Engineering Scale
1 in = 600 ft

Drawn By ATD



