FINAL COMMUNITY RELATIONS PLAN FOR

CAMP CROFT RESTORATION ADVISORY BOARD SUPPORT FORMER CAMP CROFT

SPARTANBURG COUNTY, SOUTH CAROLINA

PROJECT NO. I04SC001603

CONTRACT: W912DY-10-D-0028
TASK ORDER: 0016

NOVEMBER 2016

Prepared for:

U.S. ARMY ENGINEERING AND SUPPORT CENTER, HUNTSVILLE

by:

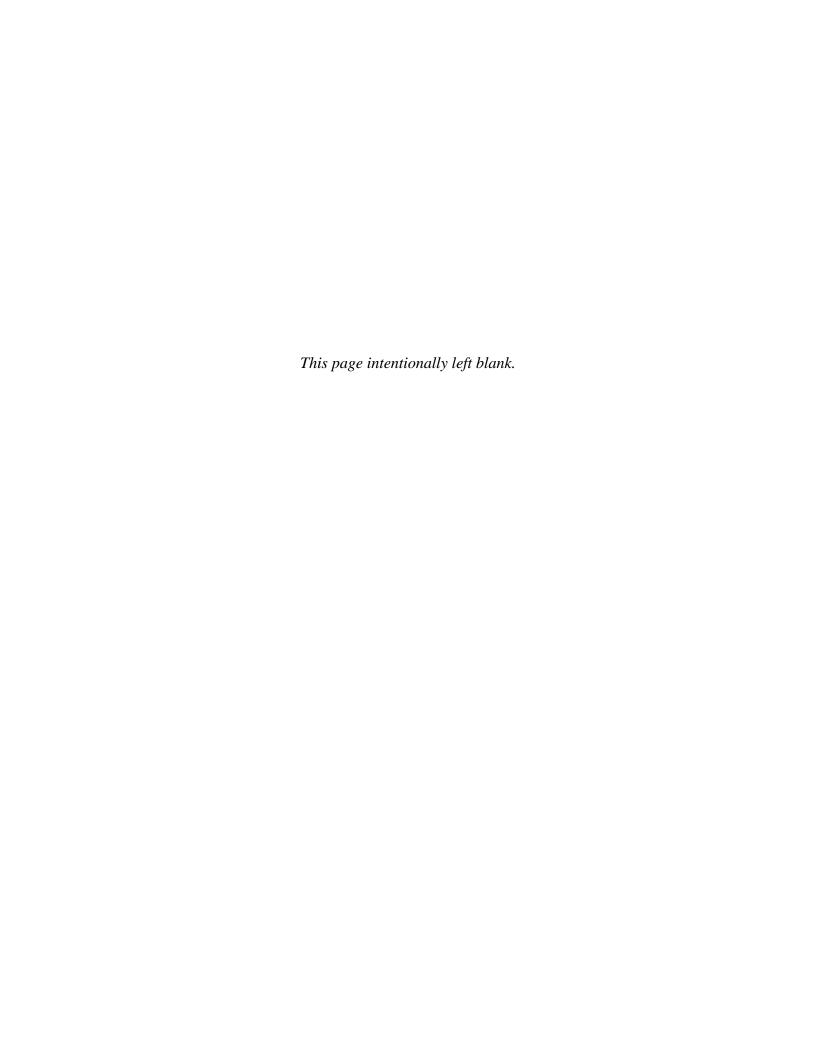
Zapata Incorporated

6302 Fairview Road, Suite 600 Charlotte, NC 28210

Signed:

Suzy Cantor-McKinney Project Manager Signed:

Michael Winningham VP, Munitions Response Services Corporate Quality Representative



Preface

THE UNITED STATES ARMY CORPS OF ENGINEER'S (USACE)

FORMERLY USED DEFENSE SITE (FUDS) PUBLIC INVOLVEMENT PROGRAM IS COMMITTED

TO PROMOTING COMMUNICATION BETWEEN CITIZENS AND THE AGENCY.

ACTIVE PUBLIC INVOLVEMENT IS CRUCIAL TO THE SUCCESS OF ANY PUBLIC PROJECT.

THE USACE'S PUBLIC INVOLVEMENT ACTIVITIES AT THE FORMER CAMP CROFT, SPARTANBURG, SC

ARE DESIGNED TO INFORM THE PUBLIC OF THE NATURE OF THE ENVIRONMENTAL ISSUES
ASSOCIATED WITH THE SITE, INVOLVE THE PUBLIC IN THE DECISION-MAKING PROCESS THAT WILL
AFFECT THEM, INVOLVE THE PUBLIC IN THE RESPONSES UNDER CONSIDERATION TO REMEDY THESE
ISSUES, AND INFORM THE PUBLIC OF THE PROGRESS BEING MADE TO IMPLEMENT THE REMEDY.




TABLE OF CONTENTS

1.0	OVE	RVIEW OF THE COMMUNITY RELATIONS PLAN	1-1
2.0	SITE DESCRIPTION AND HISTORY		
2.1	Pro	PERTY HISTORY	2-3
2.2	LO	CATION AND PHYSICAL DESCRIPTION	2-4
2.3	Pro	PERTY INSPECTIONS AND CLEANUP ACTIVITIES	2-6
2.4	Pre	VIOUS INVESTIGATIONS	2-6
3.0	COM	IMUNITY BACKGROUND	3-1
3.1	CON	MUNITY PROFILE	3-1
3.2	CHR	ONOLOGY OF COMMUNITY INVOLVEMENT	3-1
3.3	CON	MUNITY INTERESTS AND CONCERNS	3-2
4.0	PUB	LIC INVOLVEMENT PROGRAM	4-1
4.1.	1 Key	MESSAGES	4-1
4.2	CON	MUNICATION ACTIVITIES AND TECHNIQUES	4-2
5.0	REF	ERENCES	5-1
		TABLES	
Table	2-1	History of Site Use	2-3
Table	4-1	Timeframe for the Camp Croft Community Involvement Actions	
		FIGURES	
Figure	2-1	Site Location	2-5
		APPENDICES	
		Community Quesionnaire	
		Media Contacts	
		Suggested Meeting Locations	
		Public Involvement Tools	
Apper	idix E:	Stakeholder List	

ABBREVIATIONS AND ACRONYMS

AoPI Area of Potential Interest AR Administrative Record ASR Archives Search Report

CERCLA Comprehensive Environmental Response, Compensation, and Liability Act

CFR Code of Federal Regulations

CESAS U.S. Army Engineer District, Savannah District
CESAW U.S. Army Engineer District, Wilmington District

CRP Community Relations Plan

DERP Defense Environmental Restoration Program

EE/CA Engineering Evaluation/Cost Analysis

EP Engineer Pamphlet

EPA Environmental Protection Agency

ft Feet

FUDS Formerly Used Defense Site
INPR Inventory Project Report
IR Information Repository

IRTC Infantry Replacement Training Center

MC Munitions Constituent

MEC Munitions and Explosives of Concern

mm millimeter

MMRP Military Munitions Response Program

MR Munitions Response
MRS Munitions Response Site

NCP National Oil and Hazardous Substances Pollution Contingency Plan

OOU Ordnance Operable Unit
PAO Public Affairs Office
PDT Project Delivery Team
RAB Restoration Advisory Board

RI/FS Remedial Investigation/Feasibility Study

SC South Carolina

SC DHEC South Carolina Department of Health and Environmental Control

TPP Technical Project Planning

U.S. United States

USACE U.S. Army Corps of Engineers

USAESCH U.S. Army Engineer Center, Huntsville

1.0 OVERVIEW OF THE COMMUNITY RELATIONS PLAN

- a. The U.S. Army Corps of Engineers (USACE) has developed this Community Relations Plan (CRP) to facilitate two-way communication between the USACE and communities surrounding the former Camp Croft, a formerly used defense site (FUDS) located in Spartanburg County, South Carolina (SC). The USACE will use the community involvement activities outlined in this CRP to ensure that community members are continuously informed about the provided opportunities to be involved in the environmental restoration process at the former Camp Croft. Appropriate and effective communication and the timely exchange of information are imperative for maintaining community understanding and support for restoration activities and ensuring the success of this CRP.
- b. The CRP was specifically developed to support the Camp Croft Restoration Advisory Board in accordance with Engineer Pamphlet (EP) 200-3-1, Public Participation Requirements for Defense Environmental Restoration Program (DERP). The former Camp Croft includes discrete locations known to require further action to address explosives safety, human health, and environmental risks presented by munitions hazards. The USACE has and will continue to execute the public involvement activities outlined in this plan to ensure that stakeholders are provided with information essential to their understanding of USACE activities, and are given the opportunity to provide input during the decision-making process regarding future USACE activities at the former Camp Croft.
- c. This section presents an overview of the CRP. Section 2 provides a site history and a description and overview of activities that have occurred at the site. Section 3 provides a community profile and a history of community relations. Section 4 describes the projected activities intended to respond to community concerns and communication needs. Section 5 lists applicable references. A community survey, meeting locations, and contact lists are provided in the appendices.

2.0 SITE DESCRIPTION AND HISTORY

2.1 PROPERTY HISTORY

a. On November 4, 1940, the War Department announced that a new training center would be located in Spartanburg County, SC. Camp Croft Infantry Replacement Training Center (IRTC) was officially activated on Jan. 10, 1941, with housing for 20,000 trainees and support personnel. Camp Croft IRTC consisted of two general areas: a series of firing ranges and a troop housing area with attached administrative headquarters. Camp Croft IRTC served as one of the Army's principal IRTCs where approximately 250,000 Soldiers were trained. Camp Croft was also a prisoner of war camp during World War II. The installation was declared surplus to the Army's needs in November 1946 and excessed to the War Assets Administration in 1947. The site is now a mix of residential, recreational, light industry, and commercial use.

TABLE 2-1 HISTORY OF SITE USE

Known Timeframe	Known Activities		
November 1940	The War Department announced that a new training center would be		
	located in Spartanburg County, South Carolina		
January 1941	Camp Croft IRTC was officially activated, with housing for 20,000		
	trainees and support personnel.		
November 1946	The installation was declared surplus to the Army's needs in November		
	1946.		
1947	Excessed to the War Assets Administration		
1950	Land was sold by pieces to organizations and businesses, including the		
	transfer of 7,088 acres to the South Carolina Commission of Forestry for		
	the creation of the Croft State Park. The remaining acreage was converted		
	to residential housing, industrial and commercial businesses.		
November 1991	The USACE verified that the property was FUDS-eligible in a Finding of		
	Fact Memorandum		

b. The former Camp Croft was used for a variety of different purposes. It had at least 11 live ammunition-training ranges used for small arms ammunition, anti-tank rockets, anti-aircraft artillery, 60 millimeter (mm) infantry mortars, and 81 mm infantry mortars. The training range impact areas comprised a total of 16,929 acres.

2.1.1 Munitions and Explosives of Concern (MEC)

- a. Based on information in the Archives Search Report (ASR), site investigations and remedial actions, and removal actions, MEC specific to the site consists of mortars, grenades, and projectiles. The following list includes MEC recovered from the former camp:
 - Mk I and Mk II hand grenades,
 - M15 hand grenades,
 - M19 rifle grenades,
 - M1 anti-tank mine,
 - 60mm and 81mm mortars.
 - 37mm, 57mm, 105mm illumination projectiles; and
 - 2.36-inch rockets.

2.1.2 Munitions Constituents

a. Explosive components as a munitions constituent (MC) are highly unlikely to be present at concentrations that pose a risk to human health and the environment. Based on the MC analytical results, the risk assessments concluded that the potential for adverse risks to human health or ecological receptors from exposure to MC is negligible at the former Camp Croft.

2.1.3 USACE Involvement

a. The USACE verified that the property was FUDS-eligible in a November 1991 Findings of Fact Memorandum.

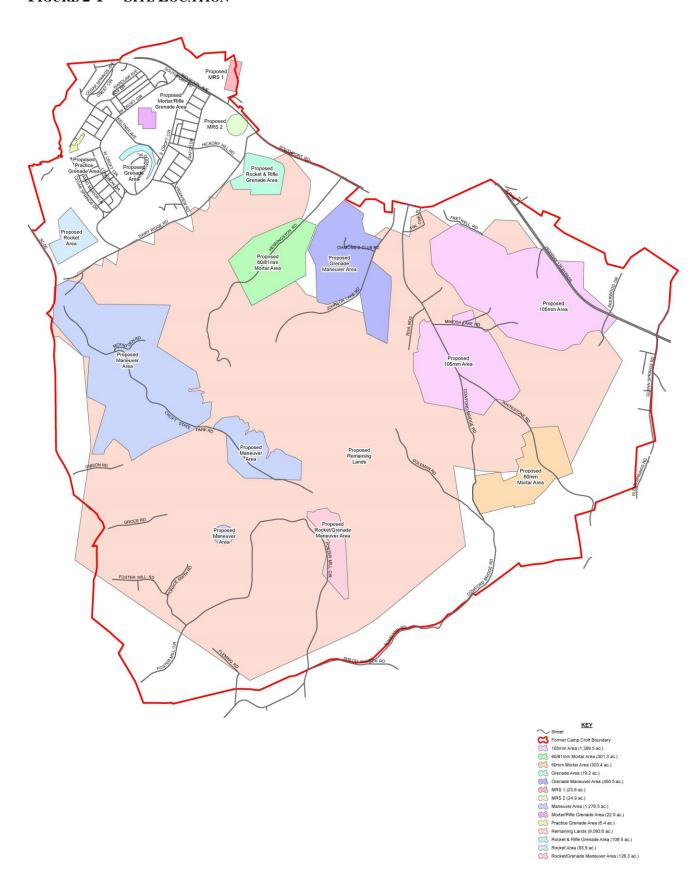
2.1.4 Community Reaction

a. The community has been actively involved with munitions response activities since 1996 with establishment of the Restoration Advisory Board. In addition, stakeholders have participated in Technical Project Planning (TPP) meetings during the Remedial Investigation/Feasibility Study RI/FS).

2.2 LOCATION AND PHYSICAL DESCRIPTION

- a. The former Camp Croft is located in the upstate of South Carolina, less than 10 miles southeast of downtown Spartanburg, SC. The site is roughly bound to the north by SC Highway 295, to the east by US Highway 176, to the south by SC Highway 150 and to the west by SC Highway 56. The site can be accessed by taking US Highway 176 south at Exit 72 along US Interstate 85.
- b. The former Camp Croft occupies approximately 19,044 acres, the majority of which includes Croft State Natural Area. Much of the land is wooded. The highest elevation is approximately 800 ft above mean sea level and topography varies only by several hundred feet. There are two man-made lakes within Croft State Natural Area; Lake Johnson and Lake Craig. The remainder of the area is a mix of residential, light industrial, and commercial use. Figure 2-1 is a Site Layout map of Former Camp Croft.

FIGURE 2-1 SITE LOCATION



2.3 PROPERTY INSPECTIONS AND CLEANUP ACTIVITIES

a. The following munitions response (MR) activities have occurred since the inception of the Community Relations Program at the former Camp Croft 1996. Two Engineering Evaluations/Cost Analyses (EE/CA) and an RI/FS have been completed for the former Camp Croft. Areas of investigation are divided into smaller, manageable areas referred to as ordnance operable units (OOUs), munitions response sites (MRS), or Areas of Potential Interest (AoPI). Munitions removal has occurred at OOU3, OOU6, and OOU7 per the recommendations of the EE/CA and subsequent Action Memoranda; an interim removal action was completed on 50 acres south and east of Dairy Ridge Road, just west of Southport Road in 2013.

2.4 Previous Investigations

2.4.1 Inventory Project Report (INPR)

a. The USACE verified that the property was FUDS-eligible in a November 1991 Findings of Fact Memorandum.

2.4.2 Archives Search Report (September 1993)

a. The 1993 ASR was prepared by the Corps of Engineers, Rock Island District to evaluate the potential for MEC. The ASR compiles information obtained through historical research at various archives and records-holding facilities, aerial photography review, interviews with persons associated with the site, and a site inspection. All efforts were directed at determining the possible use or disposal of ordnance on the site. A Supplemental ASR was prepared in 1996.

2.4.3 Engineering Evaluation/Cost Analysis (EE/CA)

a. Two EE/CAs have been prepared, one in 1996 and one in 1998.

2.4.4 Remedial Investigation

a. An RI was conducted in 2012 to characterize the nature and extent of munitions and explosives of concern (MEC) and munitions constituents (MC), and to perform and ecological and human health risk assessment to support developing and evaluating effective remedial alternatives in the Feasibility Study.

2.4.5 Lead Agency

- a. This CRP was based on guidance for Comprehensive Environmental Response, Compensation, and Liability Act (CERCLA), 42 U.S.C. §9601 to §9675 remediation activities, as implemented by the National Oil and Hazardous Substances Pollution Contingency Plan (NCP) (40 Code of Federal Regulations (CFR) Part 300).
- b. The USACE is the lead agency for the munitions response actions at the former Camp Croft, with regulatory oversight provided by the South Carolina Department of Health and Environmental Control (SC DHEC).

3.0 COMMUNITY BACKGROUND

3.1 COMMUNITY PROFILE

- a. The area known as Spartanburg County was formed in 1730 when a treaty marking the boundary between the province of South Carolina and the Cherokee Nation was signed. Today the boundary separates Spartanburg and Greenville Counties. The U.S. Bureau of Census 2015 population estimate is 297,302 people residing in Spartanburg County. The estimated racial makeup of the county was 74.5 percent White, 21 percent Black or African American, 0.4 percent American Indian and Alaskan Native, 2.3 percent Asian, 0.1 percent Native Hawaiian and Other Pacific Islander, and 1.7 percent Two or More Races. Hispanic or Latino of any race represented 6.4 percent of the population (USCB, 2015).
- b. Spartanburg County had 108,383 households reported between 2010 and 2014. The population is comprised of 23.7 percent under the age of 18, and 15.1 percent 65 years of age or older. The female population makes up 51.5 percent of the total population. The 2015 Census survey estimates that 61.3% of the civilian labor force is employed. The median household income was \$43,555 and 17.7 percent of the population was estimated to be below the poverty level in 2010-2014 (USCB, 2015).

3.2 CHRONOLOGY OF COMMUNITY INVOLVEMENT

- a In 1995, telephone surveys of local residents were conducted in an effort to determine the level of knowledge and interest in the munitions response activities underway at the former Camp Croft. Residents were also informed of the opportunity to become involved in the RAB. Telephone calls were made during the day as well as early evening hours. Ninety eight calls were made; 44 individuals participated in the interview.
- b A project-specific public Open House was held on June 8, 1995. Thirteen individuals signed the attendance sheet. The issuance of fact sheets and news releases, and conducting telephone interviews with members of the community have served to increase the awareness of the removal activities and the objectives of the RAB. Fourteen individuals signed the attendance sheet at the Oct. 24, 1995 Open House. A RAB was established in late 1995. In addition to the 18 RAB members, 17 private citizens attended the first RAB meeting on Jan.16, 1996.
- c. The RAB has been active since its inception. The term of each RAB is two years, and RAB membership is four. Average public attendance at the RAB meetings is 10-15 individuals. All RAB meetings are open to the public and announced via mailed note cards to the more than 550 individuals on the mailing list, by display advertisements in the *Spartanburg Herald Journal*, and on the website. The following lists the number of public meetings conducted since 1995. Meeting transcripts are available for review at www.campcroft.net. In addition, a public meeting to present the Proposed Plan describing remedial action alternatives was held on March 24, 2016.

YEAR	Number of RAB Meetings
1995	Two Public Open Houses
1996	8
1997	4
1998	2
1999	4
2000	3
2001	2
2002	2
2003	2
2004	2
2005	2
2006	2
2007	3
2008	3
2009	4
2010	3
2011	5
2012	4
2013	4
2014	3
2015	1
2016	2 (as of October 2016)

3.2.1.1 Administrative Record/Information Repository (AR/IR)

- a. The Camp Croft Administrative Record (AR)/Information Repository (IR) is maintained at the following locations:
 - Spartanburg County Public Library, Spartanburg, SC
 - U.S. Army Engineering and Support Center, Huntsville (AR)
 - USACE project website
- b. Refer to Appendix D for location addresses.

3.2.1.2 Mailings/Mailing List

a. The contact lists included in Appendices have been incorporated into the project mailing list. The current mailing list is dynamic and is continually updated based on meeting attendees and mailings that have been returned as undeliverable. The current mailing list includes more than 550 addresses.

3.3 COMMUNITY INTERESTS AND CONCERNS

a. Over the last 15 years, community issues/concerns have focused on the length of time required to complete munitions response actions due to funding constraints. Property owners have expressed frustration that USACE revisits the same parcels several times before a clearance is complete. In addition, individuals attending the RAB meetings have identified areas of

concern beyond those identified in the EE/CA and RI documents that they would like to see addressed. Concerns identified range from anecdotal information to confirmed MEC finds/responses by the Spartanburg County Sheriff's Department.

4.0 PUBLIC INVOLVEMENT PROGRAM

- a. The goal of this plan is to provide an effective and operational mechanism for communication and exchange of information between the USACE, stakeholders, and diverse federal, state, county and local agencies. As the USACE is committed to being open and transparent in its decision-making process, it will involve and solicit input from the community. It will be proactive and contact the community and share information in a variety of ways, such as public meetings and the distribution of informational materials. The ultimate objective is to provide useful information in a form that is understandable and accessible to the community via avenues perceived as credible.
- b. To achieve these goals, several approaches will be employed as standard practices whenever reasonable, including the following:
 - Proactively make contact with the community and its members
 - Disseminate information to the community using a combination of tools
 - Tailor information to make it understandable and relevant

4.1.1 KEY MESSAGES

- a. To best communicate with the community, the convictions that underlie USACE environmental remediation programs will be incorporated into public involvement efforts. Information on issues such as environmental contamination and remediation will be disseminated to a variety of audiences to facilitate these communications. The following messages will be incorporated into future Camp Croft informational materials:
 - **Safety**. The USACE is committed to effectively characterizing and cleaning up the former Camp Croft in a manner that provides the highest level of safety to the public, workers, and the environment.
 - **Stewardship**. The USACE is a good steward of the environment as an extension of its professionalism. It implements effective policies and practices that safeguard the environment and public well-being in a manner that the nation expects.
 - **Sustainability**. The USACE will not squander its precious environmental resources. It will use sound business and innovative environmental practices to align its current needs with those foreseen for the future.
 - **Oversight**. The USACE will conduct its activities at the former Camp Croft in compliance with Federal, state, and local environmental policies.
 - **Partnership**. The remedial investigation process at the former Camp Croft is conducted through a partnering effort among the USACE and SC DHEC.
 - **Public Involvement**. The USACE encourages the public to learn more about and become involved in its munitions response activities at the former Camp Croft.
- b. Communications with each target audience will include these messages and be tailored to meet specific information needs and interests. Additional specific messages will be developed according to specific projects and/or milestones.

4.2 COMMUNICATION ACTIVITIES AND TECHNIQUES

- a. The USACE follows EPA guidance for community involvement and preparing the CRP for CERCLA and Military Munitions Response Program (MMRP) response actions. In accordance with EPA guidance and EP 200-3-1, USACE will establish and maintain an AR/IR, facilitate public meetings, and maintain the RAB (as public interest warrants).
- b. In addition to these required community involvement activities, the USACE may initiate other activities to communicate information to the public and to promote community involvement in the former Camp Croft FUDS project.

Restoration Advisory Board

Objective: To provide citizens with a meaningful way to become actively involved, and to provide the USACE with a viable means of learning citizens' concerns and perceptions firsthand.

Action: A RAB is currently active and meets quarterly, based on agenda items.

Develop and Distribute Informational Materials

Objective: To proactively educate the community about munitions response actions and keep stakeholders updated on its status and progress through clear, accurate information.

Project Website

Objective: Mechanism to relay project-specific information to the public and the project delivery team (PDT) at an Internet WWW page.

Action: The Camp Croft website is active at www.campcroft.net. The website contains the site history, maps, fact sheets, meeting transcripts, and historical and project-related documents.

Media Relations

Objective: To issue notices for meetings and to encourage accurate media coverage of major events or milestones.

Public Meetings

Objective: To meet regulatory requirements and to update the community on progress and address community questions, concerns, ideas, and comments.

Public Comment Periods

Objective: To meet regulatory requirements and to give community members an opportunity to review and comment on remedial action decisions and plans, and to provide the USACE valuable feedback for use in the decision-making process.

Responsiveness Summaries

Objective: To summarize comments received during comment periods, document the USACE's process for considering those comments during the decision-making process, and provide responses to comments.

Administrative Record/Information Repository (AR/IR)

Objective: To provide residents with access to the documents and resources used by the USACE to reach decisions about the remedial action decisions. The AR/IR for Camp Croft is located at (see Appendix D for addresses):

- Spartanburg County Public Library
- U.S. Army Engineering and Support Center (AR)
- USACE project website

Revise CRP

Objective: To identify and address community concerns and preferences regarding munitions response activities. CRP updates may include community interviews and involve an assessment of past community involvement activities, community concerns, and communications activities and methodologies.

4.2.1 Timeframe Summary for Community Involvement Activities

a. Table 4-1 provides the general timeframe when community involvement activities will be performed by the USACE.

TABLE 4-1 TIMEFRAME FOR THE CAMP CROFT COMMUNITY INVOLVEMENT ACTIONS

Activity	Timeframe
Mailing list	Established and continually updated
Prepare and distribute information materials	For RAB meetings
Media relations	As needed as determined by the Public Affairs Office
Project Website	Update with meeting announcements, meeting transcripts, and project-related documents
Maintain Administrative Record/Information Repository	As final documents become available
Revise CRP	As needed

5.0 REFERENCES

- City of Spartanburg South Carolina, 2016. Internet WWW page at URL http://cityof spartanburg.org.
- South Carolina Government, 2016. Internet WWW page at URL http://sc.gov/Government.
- South Carolina Legislature, 2016. Internet WWW page at URL http://www.scstatehouse.gov.
- U.S. Army Corps of Engineers (USACE), 1993, Archives Search Report Findings for the Former Camp Croft Army Training Facility, U.S. Army Corps of Engineers. Rock Island District, Project Number I04SC001603.
- U.S. Army Corps of Engineers (USACE), 1996, *Archives Search Report Conclusions and Recommendations*, Former Camp Croft Army Training Facility.
- U.S. Army Corps of Engineers, 2011, *Public Participation Requirements for Defense Environmental Restoration Program.* Engineer Pamphlet 200-3-1. 30 September 2011.
- U.S. Census Bureau, 2015, *Spartanburg County, SC*. Internet WWW page at URL http://factfinder.census.gov.
- Zapata Incorporated, 2014, Final Remedial Investigation Report for the Former Camp Croft, Spartanburg, SC. October 2014.

APPENDIX A

COMMUNITY QUESTIONNAIRE

APPENDIX A – SAMPLE COMMUNITY INTERVIEW QUESTIONS

	ame:ddress:	
	lephone (H): Alternate	
Wish t	ish to join mailing list Y / N	
1.	 A remedial investigation and feasibility study was conducted at the you heard about this study? Y / N If so, how did you hear about it? 	former Camp Croft. Have
2.	2. Have you talked with any U.S. Army Corps of Engineers, state, or e the remedial investigation or any other activities at the former Camp If so, with whom did you speak?	
	Were they responsive to your concerns or questions?	
3.	3. What special interests or concerns do you have about the former Ca investigation, and why is this of particular interest or concern?	mp Croft or the remedial
4.	4. Have any of your friends or neighbors talked with you to express in remedial investigation, and if so, what were their concerns or interest	
5.	5. If you had a question or concern, what would you do? Is there some contact?	eone you would call or
6.	6. Would you be interested in joining a mailing list to receive fact she information about this project? Y/N	ets and other general
7.	7. How does the community generally receive information about local TV, newspaper, other?)	events and news (i.e, radio

8.	information and better involve you in the decision-making process at the former Camp Croft?			
	Newspaper(s)			
	Radio/TV			
	Information Repository (suggested location)			
	Community Hotline			
	Community Meetings (suggested time/location)			
	Formal Briefings			
	Property Visits			
	Website			
	Restoration Advisory Board			
	Other			
9.	How frequently would you like to receive information? Monthly Bi-monthly Quarterly Annually When events warrant Other			
10.	Can you suggest anyone else (friend, neighbor, group, informal or formal leader) that we should contact or who might want to be included on the mailing list?			
11.	Is there anything else you would like to mention that we have not talked about? If in answering this question you provide "historical" information, please identify the source of the information.			
	Privacy Act Statement			

Principal Purpose: To identify the attitudes and concerns of area residents concerning activities at the MMRP or HTRW project during the study phase. The requested information will be used to develop a Public Involvement Plan for the specific project in question. The information will also be used by the Army to develop a mailing list of individuals interested in receiving fact sheets and other general information about the study. Disclosure of the requested information is voluntary. Failure to provide all the requested information may lessen the effectiveness of the public involvement program for the project.

Authority: 10 U.S. Code (USC) 2705.

APPENDIX B

MEDIA CONTACTS

MEDIA CONTACTS

Television Stations:

Station Channel		Address	Phone
WYFF – NBC	4	505 Rutherford Street, Greenville, SC 29609	864-242-4404
WSPA – CBS	7	250 International Dr., Spartanburg, SC 29303	864-576-7777
WHNS – Fox	21	21 Interstate Court, Greenville, SC 29615	864-288-2100
WNTV – ETV	29	1041 George Rogers Blvd.	803-737-3200
		Columbia, SC 29201	
WRET – ETV	49	1041 George Rogers Blvd.	803-737-3200
		Columbia, SC 29201	

Newspapers:

Spartanburg Herald-Journal 189 W. Main Street Spartanburg, SC 29306

Tel.: 864-582-4511

Radio Stations:

Station	Frequency	Format	Address	Phone
WESC	92.5 FM	Country	101 N. Main Street, Greenville, SC 29601	864-242-4660
WFBC	93.7 FM	Top 40	501 Rutherford Street, Greenville, SC 29609	864-476-9814
WGTK	94.5 FM	Easy Listening	920 Wade Hampton Blvd., Greenville, SC 29609	864-242-6240
WSPA	98.9 FM	Adult Contemporary	25 Garlington Road, Greenville, SC 29615	864-271-9200
WRTH	103.3 FM	Classic Hits	225 S. Pleasantburg Drive, Greenville, SC 29607	864-751-0113
WSPA	910 AM	News/Talk Radio	6665 Pottery Road, Spartanburg, SC 29303	864-595-9500
WORD	950 AM	News/Talk Radio	6665 Pottery Road, Spartanburg, SC 29303	864-595-9500
WYRD	1330 AM	News/Talk Radio	25 Garlington Road, Greenville, SC 29615	864-271-9200
WPCI	1490 AM	Rhythmic Oldies	1490 Mayberry Street, Greenville, SC 29601	864-370-1490
WASC	1530 AM	Urban Contemporary	1650 Wofford Street, Spartanburg, SC 29301	864-585-1530

APPENDIX C

SUGGESTED MEETING LOCATIONS

SUGGESTED MEETING LOCATIONS

Primary Meeting Location:

Spartanburg Marriott 299 N. Church St. Spartanburg, SC 864-596-1211

Additional Meeting Locations:

Converse College Radisson Hotel and Suites Spartanburg Community College Spartanburg County Public Library Wofford College

APPENDIX D

PUBLIC INVOLVEMENT TOOLS

PUBLIC INVOLVEMENT TOOLS

Documents about the Former Camp Croft are available for public review in two locations; those include the public document repository on the second floor of the Spartanburg County Public Library and the USACE, Charleston District office. As additional documents are generated, they will be placed in this public repository.

Local Repository:

Spartanburg County Public Library 151 South Church Street Spartanburg, SC 29306 Tel.: 864-596-3500

Fax: 864-596-3518

Web: http://www.infodepot.org

Hours of Operation:

Monday to Friday – 9am to 9pm

Saturday – 9am to 6pm Sunday – 1:30pm to 6pm

Examples of Public involvement tools, such as news releases, newspaper ads, and fact sheets can be found at the following sites:

http://www.publications.usace.army.mil/Portals/76/Publications/EngineerPamphlets/EP 200-3-1.pdf

http://www.asaie.army.mil/Public/IE/Toolbox/default.html

Project Website

http://www.campcroft.net

Other Resources

Detailed DERP-FUDS information available at U.S. Army Corps of Engineers Website: http://www.usace.army.mil/Missions/Environmental/FormerlyUsedDefenseSites.aspx

APPENDIX E

STAKEHOLDER LIST

UNITED STATES ARMY CORPS OF ENGINEERS (USACE) PROJECT CONTACTS

Ray Livermore Terrence Hamil Project Manager Project Manager

USACE, Wilmington District U.S. Army Engineering and Support Center

CESAW-PM-M
CEHNC-OE-DC
69 Darlington Avenue
Wilmington, NC 28403
Tel.: 910-251-4702
CEHNC-OE-DC
4820 University Square
Huntsville, AL 35816-1822
Tel.: 256-895-1258

Email: Raymond.R.Livermore@usace.army.mil Email: Terrence.L.Hamil@usace.army.mil

Brett Frazier Julie Hiscox Technical Manager FUDS Manager

U.S. Army Engineering and Support Center USACE, Savannah District

 6840 University Square
 CESAS-PM-H

 Huntsville, AL 35801
 Savannah, GA 31402

 Tel.: 256-895-1874
 Tel.: 912-652-5363

Email: Brett.W.Frazier@usace.army.mil Email: Julie.A.Hiscox@usace.army.mil

Glenn E. Jeffries

Corporate Communications
USACE, Charleston District
Tel.: 843-329-8123

Billy E. Birdwell
Corporate Communications
USACE, Savannah District
Tel.: 912-652-5014

Email: Glenn.E.Jeffries@usace.army.mil Email: Billy.E.Birdwell@usace.army.mil

LOCAL OFFICIALS

Mayor:

Mayor Junie L. White City of Spartanburg City Hall

145 W. Broad Street Spartanburg, SC 29306 Tel.: 864-596-2019

City Council:

Honorable Sterling Anderson City Council District #1 City Hall 145 W. Broad Street

Spartanburg, SC 29306 Tel.: 864-596-2019

Honorable Rosalyn Henderson Myers

City Council District #3

City Hall

145 W. Broad Street Spartanburg, SC 29306

Tel.: 864-596-2019

Honorable Jerome Rice City Council District #5

City Hall

145 W. Broad Street Spartanburg, SC 29306

Tel.: 864-596-2019

Spartanburg County Council:

Honorable Jeff Horton - Chairman County Council P.O. Box 5666

Spartanburg, SC 29304 Tel.: 864-583-0963

Spartanburg County Sheriff's Office:

Sheriff Chuck Wright 8045 Howard Street Spartanburg, SC 29303

Tel.: 864-503-4500 Fax: 864-503-4561 **Surrounding Mayors:**

Mayor Michael Meissner

Town of Pacolet

180 Montgomery Avenue

Pacolet, SC 29372

Tel.: 864-474-9504

Honorable Jan Scalisi City Council District #2

City Hall

145 W. Broad Street Spartanburg, SC 29306

Tel.: 864-596-2019

Honorable Laura Stille City Council District #4

City Hall

145 W. Broad Street Spartanburg, SC 29306

Tel.: 864-596-2019

Honorable Erica Brown City Council District #6

City Hall

145 W. Broad Street Spartanburg, SC 29306

Tel.: 864-596-2019

Honorable David Britt County Council District #3

P.O. Box 5666

Spartanburg, SC 29304

Tel.: 864-595-3314 ext. 264

Lt. John F. Dyas

366 North Church Street Spartanburg, SC 29304

Spartanburg Public Safety Department:

Marion Blackwell Fire Chief 145 W. Broad Street Spartanburg, SC 29306 Tel.: 864-596-2083 Croft Fire District 370 Cedar Springs Road Spartanburg, SC 29302

Pacolet Fire Department 160 Hillbrock Circle Pacolet, SC 29372

South Carolina Department of Health and Environmental Control:

Kent Krieg SC DHEC Lead Regulator 2600 Bull Street Columbia, SC 29201 803-898-0255

STATE OFFICIALS

SC Senate:

Glenn G. Reese District 11 - Spartanburg County 502 Gressette Bldg. Columbia, SC 29201 (803) 212-6108 Lee Bright District 12 – Greenville and Spartanburg Counties 602 Gressette Bldg. Columbia, SC 29201 (803) 212-6008 Shane R. Martin District 13 - Greenville, Spartanburg & Union Counties 501 Gressette Bldg. Columbia, SC 29201 (803) 212-6100

SC House of Representatives:

Harold Mitchell, Jr.
District 31 - Spartanburg County
414C Blatt Bldg.
Columbia, SC 29201
(803) 734-6638
J. Derham Cole, Jr.
District 32 - Spartanburg County
402B Blatt Bldg.
Columbia, SC 29201
(803) 212-6790
Edward R. "Eddie" Tallon, Sr.
District 33 - Spartanburg County
402A Blatt Bldg.
Columbia, SC 29201
(803) 212-6893

P. Michael Forrester
District 34 - Spartanburg County
402C Blatt Bldg.
Columbia, SC 29201
(803) 212-6792
Donna C. Hicks
District 37 - Spartanburg County
402D Blatt Bldg.
Columbia, SC 29201
(803) 212-6878
Norman D. "Doug" Brannon
District 38 - Spartanburg County
530C Blatt Bldg.
Columbia, SC 29201
(803) 212-6876

FEDERAL OFFICIALS

U.S. Senate:

Senator Lindsey Graham 290 Russell Senate Office Building Washington, DC 20510 Tel.: 202-224-5972

Senator Tim Scott 104 South Main Street, Suite 803 Greenville, SC 29601 Tel.: 864-233-5366

U.S. House of Representatives:

Representative Trey Gowdy 1237 Longworth House Office Building Washington, DC 20515

Tel.: 202-225-6030

ENVIRONMENTAL AND CITIZEN GROUPS

SC Dept. of Parks, Recreation and Tourism Executive Director

1205 Pendleton Street

Columbia, SC 29201

Spartanburg Area Conservancy
100 E. Main Street, Suite 7
Spartanburg, SC 29306

Croft State Natural Area Horsemen's Association 450 Croft State Park Road PO Box 2283
Spartanburg, SC 29302 Spartanburg, SC 29304

Cotton Creek Golf Club

640 Keltner Avenue

Spartanburg, SC 29302

Junior League of Spartanburg
615 E. Main Street
Spartanburg, SC 29302